Fourth Plenary Meeting of the UN-IGIF High Level Group

Capacity Development Working Group







Capacity Development Working Group



Translation of UN-IGIF Documents



D

Capacity Development Materials



Enabling a better future with location data

E Updated Work Plan

Capacity Development Working Group

Leadership

- → Leaded by Argentina.
- → Vacant Co-lead.

Working Group Dynamic

- → 12 members regularly and actively participating.
- → Sub-Working Groups.
- \rightarrow Monthly meetings.



Capacity Development Working Group

2

3

4

Ongoing Tasks and Activities

Translation of UN-IGIF Documents

Global Survey on the Use and Implementation of the UN-IGIF Report

Capacity Development Materials

Updated Work Plan




1 Translation of UN-IGIF Documents



Collaboration of 13 Member States - 40 people involved.



8 documents available for translation.





Translation and Publication Status

Language	Translation	Review	Agreements	Reviewed and Published
Arabic	8	8	8	2
French	8	8	8	6
German	6	2	2	-
Portuguese	6	6	1	-
Russian	7	1	1	-
Spanish	8	8	8	4
Serbian	8	2	2	-
Advance Status	91%	63%	54%	21%



Reflections to consider



Ready for approval status.



Tracking of document changes.



Schedule for document reviewing and publishing.



Move forward with the translation of the remaining documents.



Purposes









Evaluating Integration.



Gathering Feedback.



Structure

- I. General Information About the Member State and the Respondent.
- I. Awareness and Usage of the UN-IGIF.
- I. Employed Approach.
- I. Utilization of UN-IGIF Documents.
- I. Support Received.
- I. Current Stage in the Implementation Process.
- I. Materials Developed.
- I. Sources of Funding.

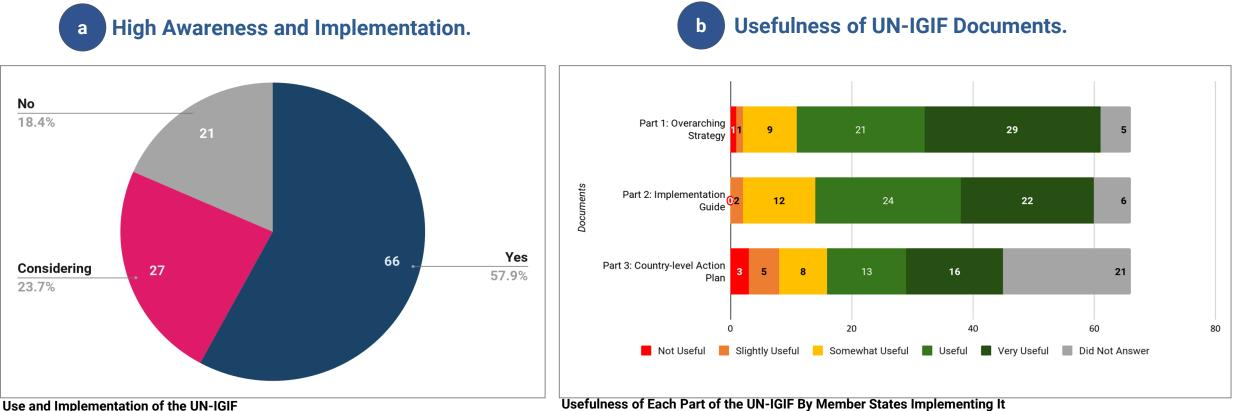




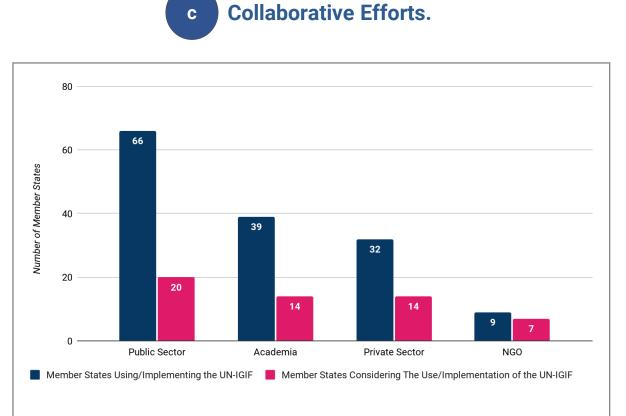




Key Findings

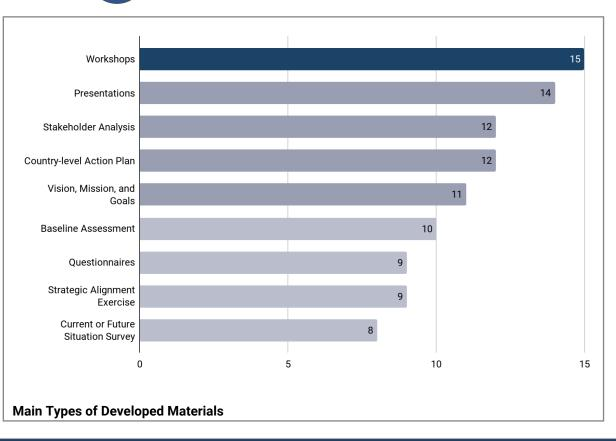






Participation by Sector







Preliminary Conclusions

- → Survey as a powerful tool for understanding the use and implementation of the UN-IGIF.
- → Results contribute to the strengthening of the Action Plans.
- → Survey as instrument for identifying implementation cases of the UN-IGIF.
- → Participation of all stakeholders to deepen the analyses.
- → Survey should be repeated every two years, considering:
 - a. Collective construction.
 - b. Assessment of the UN-IGIF documents' usefulness.



Goal

Identification and publication of materials on UN-IGIF implementation, developed by Member States.

Activities

C	2

Global Survey on the Use and Implementation of the UN-IGIF as a tool.

Development of a methodology for cataloging and publishing collected materials.



Identification of available materials used by Member States implementing the UN-IGIF.



Conversations with ECLAC and

the Communications WG.



INTEGRATED GEOSPATIAL INFORMATION FRAMEWORK

4 Updated Work Plan



Build Capacity and Improve the UN-IGIF

- →Provide guidance, assistance, and capacity development resources and materials for Member States
 >Encourage exchange and charing of
- →Encourage exchange and sharing of UN-IGIF best practices and experiences
- →Develop means to evaluate effectiveness of the UN-IGIF, identify gaps or deficiencies, and provide advice and support to Member States
- →Review UN-IGIF documents to keep pace with changing geospatial knowledge and technologies



CD-WG Work Plan


Goal 3 – Build Capacity and Improve the UN-IGIF

Tasks	Strategic Objective	Actors and/or Stakeholders	Channels/ methods	Responsible HLG-IGIF Member	Resources Required	Deliverable(s) - Current Status - Completion Date	Priority
[1] Provide guidance, assistance, and capacity development resources and materials for Member States.	and implementation of	Member States, HLG- IGIF	Website, UN-IGIF Forums and events.				
 a) Contribute to development, updating, and accessibility of UN- IGIF documents, including the Overarching Strategy, Implementation Guide, Country-leve Action Plans, related appendices/tools. 	encourage the use of documents and resource materials available to support development and implementation of Country-level Action Plans.	UN-GGIM Secretariat, Regional Committees, Member States.		Mexico, Argentina, Chile, Saudi Arabia, Brazil, Belgium, Canada, Morocco, Mozambique, Russia, Germany, Serbia, Academic Network and others.	Translation skills.	Completed documents posted to centralized website for all Member States to access, including translated versions of the finalized UN-IGIF documents and tools translated into other languages. Recommendations for the development of training or other materials.	Ongoing



4 Updated Work Plan

CD-WG Work Plan







CD-WG Work Plan

Focus Action 1: Provide guidance, assistance, and capacity development resources and materials for Member States which involves.

i. Continuity of UN-IGIF documents translation.

ii. Identification of Member States seeking to make operational the UN-IGIF.

Focus Action 2: Encourage exchange and sharing of best practices and experiences from using the UN-IGIF at the country level, including use cases.

- i. Identification, documentation and dissemination of lessons learned and best practices.
- ii. Promotion of workshops.





CD-WG Work Plan

Focus Action 3: Develop means to evaluate the effectiveness of the UN-IGIF, identify and understand gaps or deficiencies in its use, and provide advice and support to Member States in evaluating its effectiveness.

Contribute to regular surveys in collaboration with actors promoting the implementation of the UN-IGIF.

Focus Action 4: Periodically review UN-IGIF documents to keep pace with changing knowledge and technologies regarding geospatial information and its evolution.

Identification of new trends and needs that must be addressed and considered in updating the UN-IGIF.



Thank you

Mg. Lic. Marcelo Emery

Co-lead Capacity Development Working Group High Level Group - UN-IGIF memery@ign.gob.ar



