Transforming our world -The 2030 Agenda for Sustainable Development





Meeting of the High-level Group on the UN Integrated Geospatial Information Framework

Jeddah, Saudi Arabia 02 February 2025

Secretariat for of the Committee of Experts on Global Geospatial Information Management

Statistics Division

Department of Economic and Social Affairs

United Nations



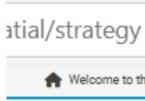
DEDICATED WEB-PRESENCE

14/101

Enhancing global geospatial information management arrangements

(f) Recommended a **dedicated and easily accessible web presence** for the United Nations Global Geospatial Knowledge and Innovation Centre on the website of the Committee of Experts, alongside the links to the United Nations Global Geodetic Centre of Excellence and the United Nations Integrated Geospatial Information Framework;



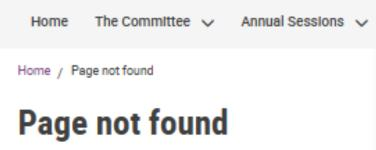


Welcome to the United Nations

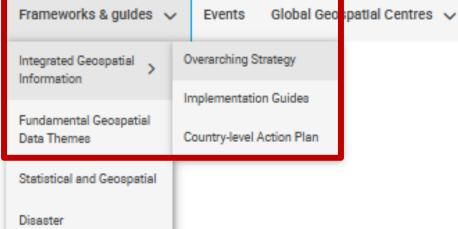


Committee of Experts on Global Geospatial Information Management

Q SEARCH

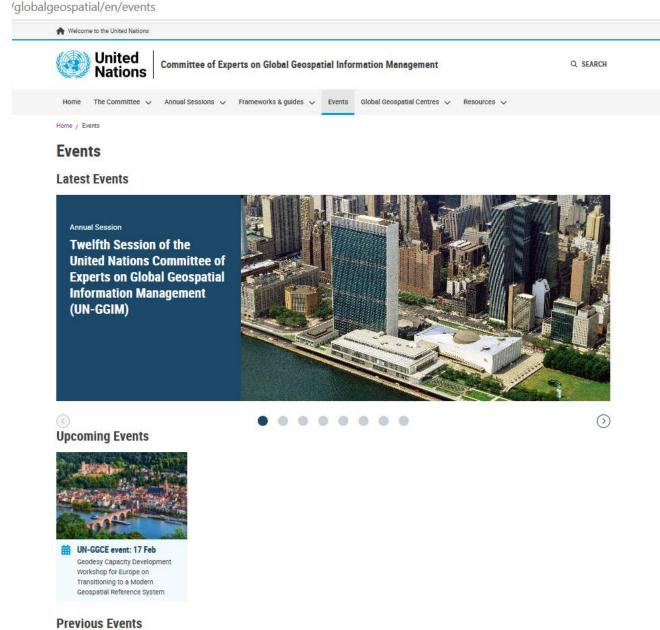


The requested page could not be found.





Resources V



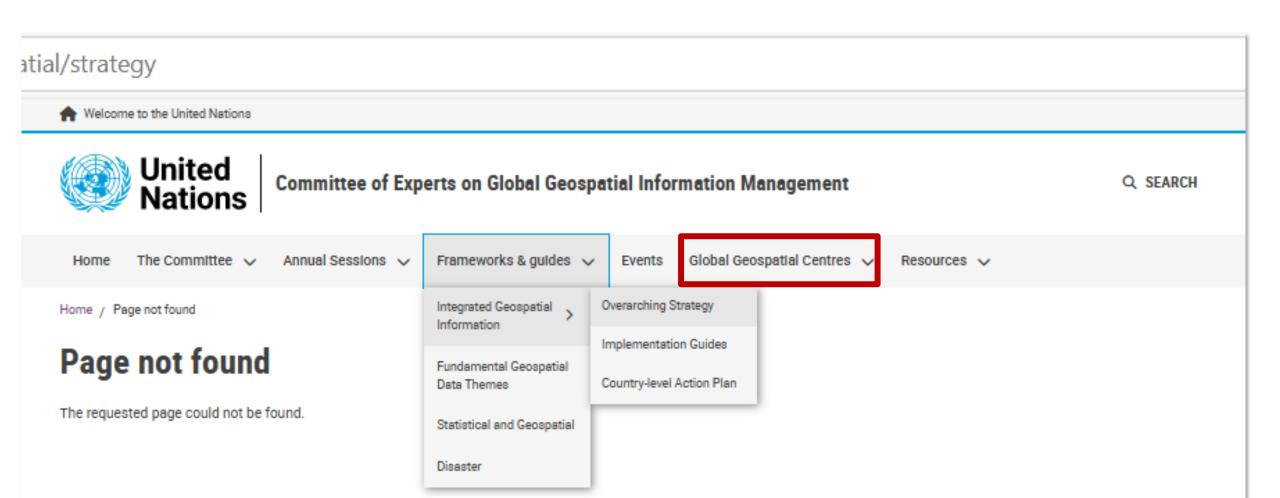


Showing 1-5 of 6 results found.

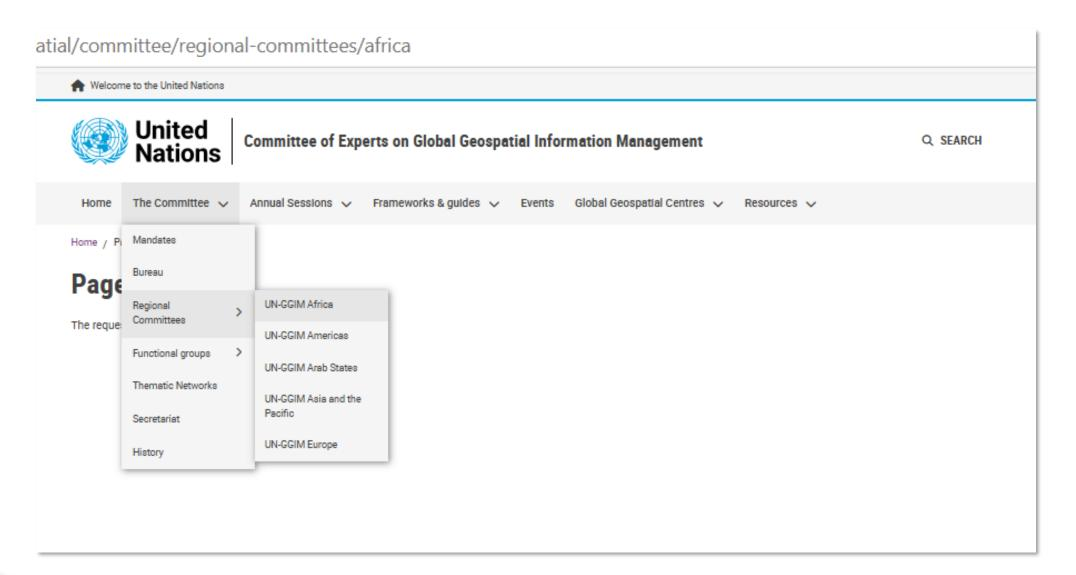
05 December 2024 UN-GGCE - International Workshop on Joining Land and Sea with BIG

In the thirteenth session of the United Nations Committee of Experts on Global Geospatial Information Management (UN-GGIM), both the UN-GGIM Expert

ial information to address global challenges ggim.un.org









IMPLEMENTATION GUIDES 'SUITE OF DOCUMENTS'

Decision 14/105 United Nations Integrated Geospatial Information Framework

(d) Acknowledged the urgency to refine and finalize the remaining Framework Implementation Guide suite of documents and to digitally publish those documents and resource materials supporting the preparation of country-level action plans, and requested the Secretariat to prioritize those tasks after the fourteenth session; and further acknowledged the need to mobilize necessary resources, volunteered and extrabudgetary, to support and sustain those efforts;



IMPLEMENTATION GUIDES 'SUITE OF DOCUMENTS'

2022 versions

- Solving the Puzzle Arabic | English | French | Spanish
- Strategic Pathway 1: Governance and Institutions Arabic | English | French | Spanish
- Strategic Pathway 2: Policy and Legal (forthcoming)
- Strategic Pathway 3: Financial Arabic | English | French | Spanish
- Strategic Pathway 4: Data (forthcoming)
- Strategic Pathway 5: Innovation(forthcoming)
- ▶ Strategic Pathway 6: Standards Arabic | English | French | Spanish
- Strategic Pathway 7: Partnerships Arabic | English | French | Spanish
- Strategic Pathway 8: Capacity and Education Arabic | English | French | Spanish
- ▶ Strategic Pathway 9: Communication and Engagement Arabic | English | French | Spanish



CURRENT PRIORITIES

- Organize and coordinate the proceedings and attendance to the plenaries of the HLG-IGIF
- Coordinate and support the operationalization and the implementation of the work programme of the UN-GGKIC
- Facilitate and coordinate subregional expert meetings and workshops to ensure the awareness and continued adoption of the UN (across regions)
- Complete the 'suite of documents' that remains pending SP02, SP04, SP05
- Coordinate and oversee the revised web-presence related to UN-GGKIC, UN-GGCE, and UN-IGIF
- Publish Country-level Action Plans
 - Germany (2022) English | German
 - Serbia (2024) English | Serbian
 - Tonga (2023) English NEW!







































"Positioning geospatial information to address global challenges"



of the United Nations
Committee of Experts on
Global Geospatial
Information Management

6-8 August 2025 UN Headquarters New York, USA

