

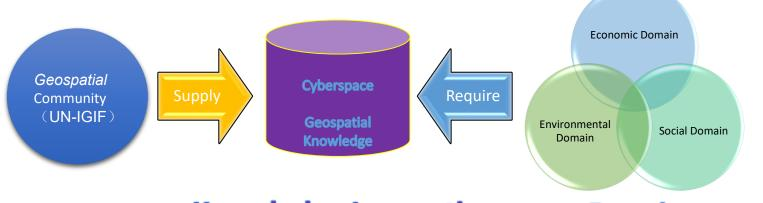
# UN GEONOW 2025

# Provisional Event PLAN

Dr. Li, Pengde Director, UN-GGKIC Deqing, China



## **Technical Problem >>> Experiment Solution**



## **Knowledge Innovation <<< Requirement**

## GeoNow: Geospatial Knowledge Empowering All Now

## **Review: UN GEONOW 2024**



The first "United Nations Geospatial Knowledge and Innovation Week" (UN GEONOW) was held in Deqing, China from **21- 24 October, 2024** under the theme of "**Geospatial Ideas Benefiting Our World**". The event

focused on the peer-to-peer exchanges on the innovation of geospatial information application scenarios.

20 Activities 50 countries 1000+ Attendees 2000000+ Attentions

- Navid Hanif, Assistant Secretary-General of the United Nations
- Liu Guohong, vice minister of the Ministry of Natural Resources of China
- Dejan Jakovljevic, Director of Digitalization and Informatics, FAO
- Tiziana Bonapace, Director of Information and Communications Technology and Disaster Risk Reduction Division, ESCAP



- Xu Wenguang, executive vice governor of Zhejiang Provincial Party Committee
- Josef Strobl, Academician of the Austrian Academy of Sciences, University of Salzburg
- Abbas Rajabifard, Professor, Director of the Department of Intelligence and
  Sustainable Development



## **Review: UN GEONOW 2024**



#### **UN Geospatial Information Application**

#### Conference

- 40+ Organizations from 10 + Countries
- · Cutting-edge Technologies and Applications



2

#### **Moganshan Talks**

- 1 Digital Twins and Smart Cities
- ② Smart Agriculture and Food Security
- ③ Natural Resources Investigation and Territorial Spatial Governance
- ④ Clean Energy and Green Mining
- (5) Climate Change and Disaster Risk Reduction
- 6 Geo-modelling and Geospatial Intelligence

### International Symposium on Leadership

#### Development of Global Geospatial Knowledge

- Promoted the development of geospatial leadership at global, regional, national and local levels
  - GIS Talent Cultivation + UN Geospatial Information Think Tank

## International Cooperation and Communication

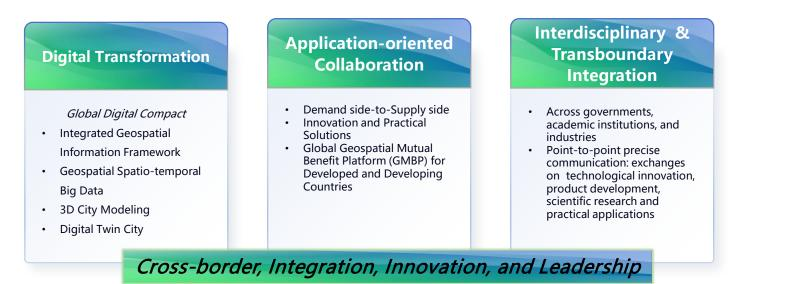
- Data Governance & Digital Transformation
- Disaster Risk Reduction & Sustainable Development
- UN-led Multilateral Initiatives

GEONOW 2024





## **Review: UN GEONOW 2024**



### Future GEONOW

Establish the UN GEONOW brand and explore the development of UN geospatial information think tank

Target on technological advancements, and enhance geospatial governance capacity

Advance geospatial intelligence and accelerate the implementation of the 2030 Sustainable Development Goals



## **Event Theme: Geospatial Ideas Benefiting Our World**

Date: 3-7 November 2025

Location: Deqing, China

Guiding Institutions : United Nations Department of Economic and Social Affairs Ministry of Natural Resources of China

Organizer: UN GGKIC



10 Nov. , 2025	
Pre-meeting: Geospatial Leadership Training Workshop	Pre-meeting: Global Geospatial Youth Dialogue
Pre-meeting: Work Groups Meeting Session	Pre-meeting: Local Field Works
11 Nov., 2025	
Relevant Symposiums and Workshops	
12 Nov., 2025	
Opening Ceremony	MOGANSHAN Talks
13 Nov., 2025	
MOGANSHAN Talks	MOGANSHAN Talks
14 Nov., 2025	
MOGANSHAN Talks	Closing Ceremony
10 Nov., 2025—14 Nov., 2025	
UN Geospatial Application Exhibition	
10 Nov., 2025—14 Nov., 2025	
Side Events	Side Events

## Participation and Contribution



- IAC Members
- CAP Progress Monitoring
  - Southern Africa regional UN-IGIF WS Participants (2025 MAR)
  - Central Asia regional UN-IGIF WS Participants (2025 SEP)
  - West Africa regional WS (2025 OCT)
  - SIDS countries (UN-IGIF WS in Fiji and Caribbean 2024)
- Ministerial Talks
- Mid-level GIS Managers
- Regional and local Universities with Geospatial Programs
- Local Government bodies
- Researchers
- Geospatial Industries and Entrepreneurs

## **Geospatial Application Expo**



## 1. Integrated Platform for Global Earth Observation

- Application development
- Platform demonstration
- Users' experience
- Global Launch

## 2. Geospatial-Driven Agriculture Monitoring for SDGs

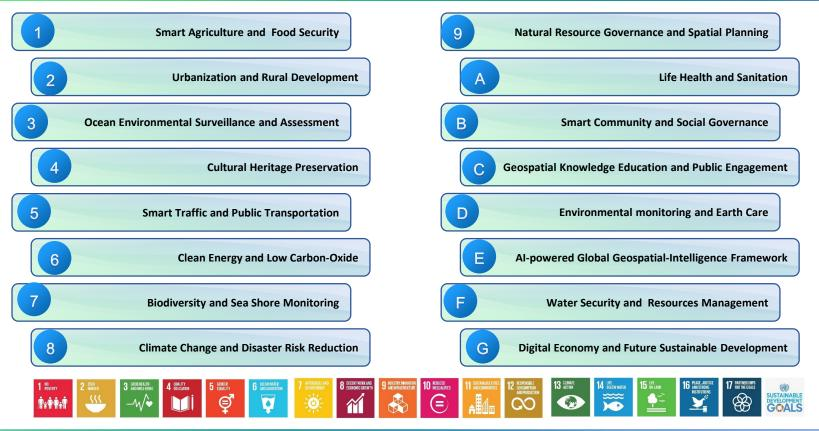
- Latest geospatial technology in agriculture
- Demonstration of GNSS guided tools
- GIS in crop harvest and post harvest management

## 3. AI for UN-IGIF implementation

- One-stop shop for UN-IGIF related materials (documents, references, ...)
- Application development process
- Demonstration of AI prompt for UN-IGIF reference
- Application launch

## **UN GEONOW 2025: Moganshan Talks**





## **UN GEONOW 2025: Target Outcome**

2



## Global Geospatial Knowledge Innovation Alliance

Construct a global innovation system in the field of geospatial information to unite the resources and work together on the issues of the Geo industry, innovation, and future development

### Global Youth Foundation for Geospatial Knowledge Innovation

Build a public foundation to support geospatial information technology innovation, talent cultivation, and international cooperation, etc.

### **Social Rewards**

1. World Geospatial Information Distinguished Contribution Award

 For outstanding talents who have made outstanding contributions in areas such as the popularization of geographical information knowledge, technological development, and innovative integration of applications.

2.Top 10 World Geospatial Application and Innovation Awards

Top 10 worldwide geospatial information application cases

### **UN GEONOW 2025: Target Outcome**

5

6



### Moganshan Talks

Promote technical cooperation, introduce geo application guide and geo knowledge portal Introduce public products developed by UN GGKIC and partners (open source technical platform, SDGs evaluation system, etc).

### Introduce Training Network and

### the International Institute for Geospatial Knowledge and Innovation

- The Secretariat of the Global Geospatial Information Innovation Alliance (in construction)
  - The starting point of the international partnership network on talent cultivation
    - Supported by the public foundation and strategic partner institutions.

### Build the UN GEONOW Brand

- Register the GEONOW trademark;
- Apply for the web domain name and build the official website;
- Improve digital communication (participants management system, WeChat mini-program, social media accounts, and etc.).

## Thanks For Attention!