

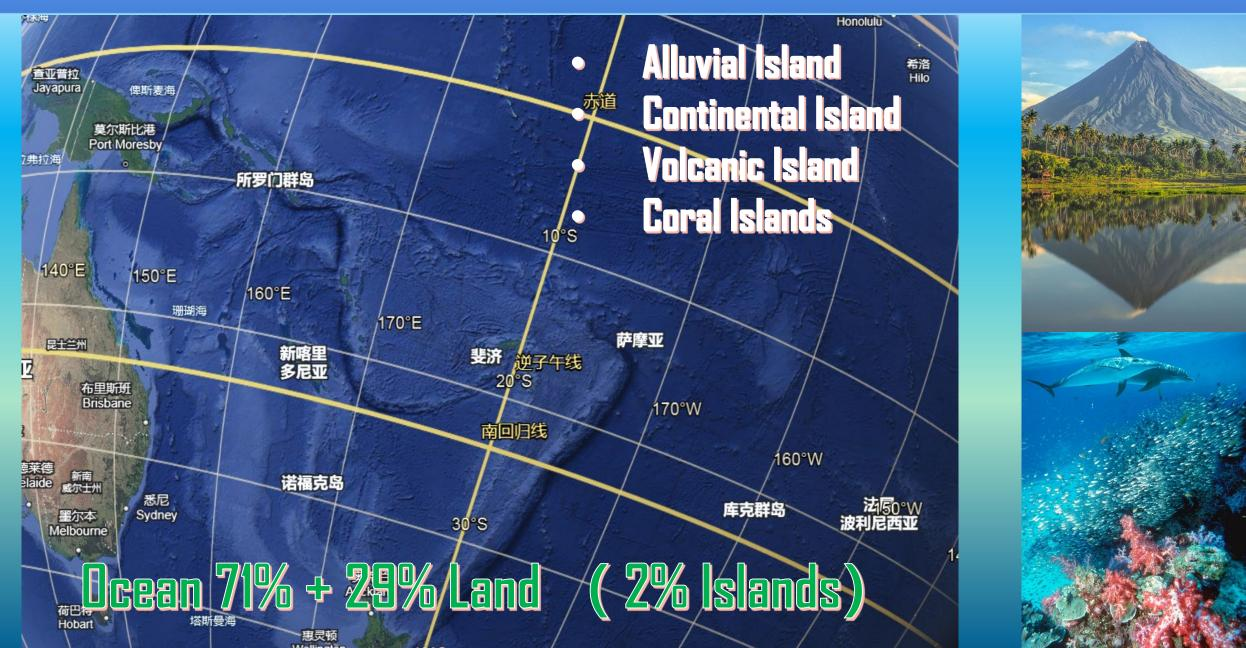




Geospatial Knowledge for Sustainable Development in PICT

United Nations Global Geospatial Knowledge and Innovation Centre

Islands: Integrated Components of the Earth



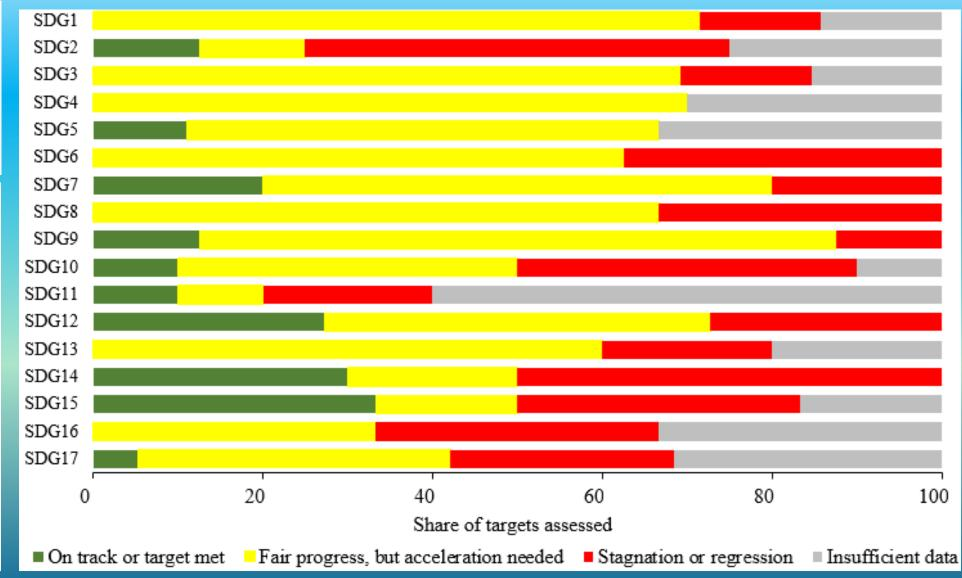
UN 2030 Agenda and Assessment

SUSTAINABLE GOALS NO POVERTY **....** Ø Q $\mathbf{c}\mathbf{o}$ î 16 PEACE, JUSTICE AND STRONG INSTITUTIONS 17 PARTNERSHIPS 13 ACTION SUSTAINABLE DEVELOPMENT GOALS R 5

2023

The Sustainable Development Goals Report
Special edition





Summit of the Future and Outcome Documents



humanity.

I. Sustainable development and financing for development (Actions 1~12)
II. International peace and security (Actions 13~27)
III. Science, technology and innovation and digital cooperation (Actions 28~33)

Pact for the Future

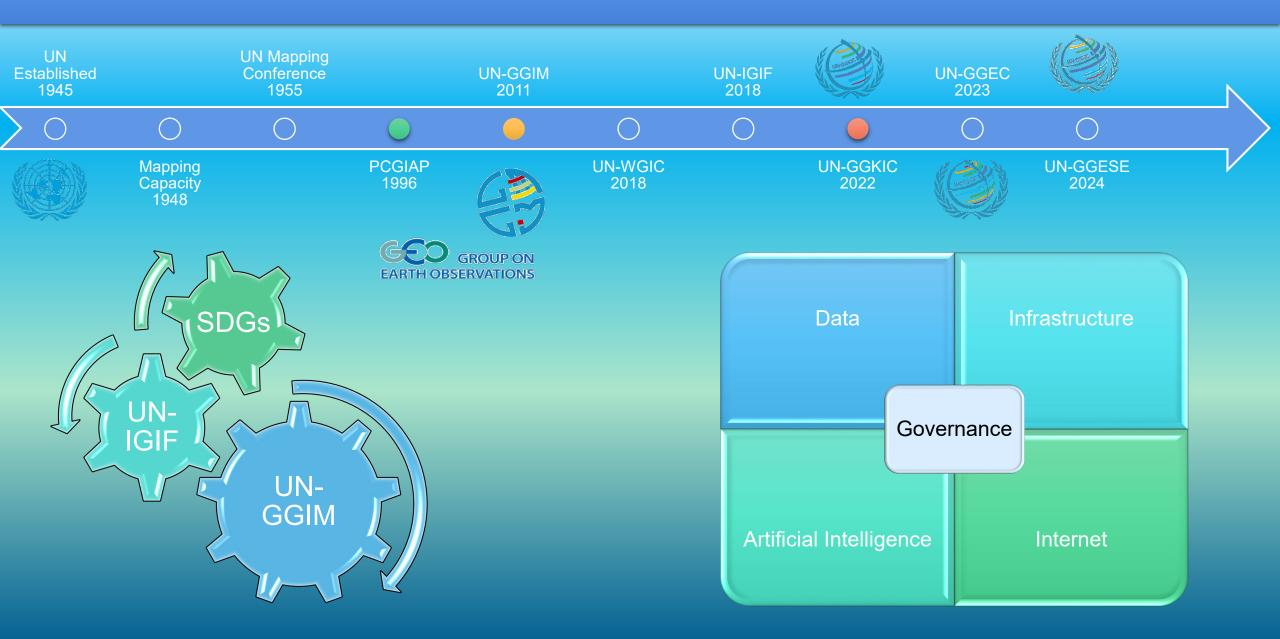
- IV. Youth and future generations (Actions 34~37)
- V. Transforming global governance (Actions 38~56)

Global Digital Compact

Close all digital divides and accelerate progress across the SDGs;
 Expand inclusion in and benefits from the digital economy for all;
 Foster an inclusive, open, safe and secure digital space that respects, protects and promote human rights;
 Advance responsible, equitable and interoperable data governance approaches;
 Enhance international governance of artificial intelligence for the benefit of

Declaration on Future Generations

Global Geospatial Governance for the Future



UN-GGKIC and Strategic Goals



Geospatial IDEAS Benefiting Our World !

United Nations Global Geospatial Knowledge and Innovation Centre Huzhou (Deqing), Zhejiang,China

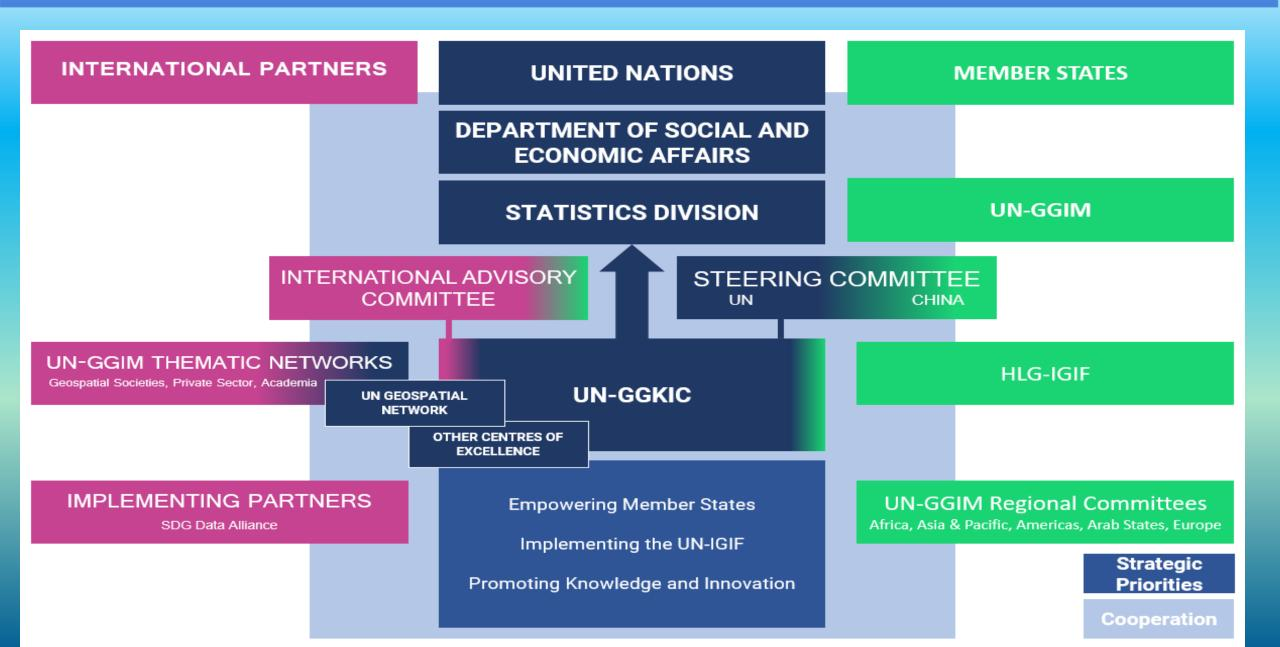
Developing leadership and collaboration
 Addressing national priorities, accelerating the goals
 Fostering geospatial knowledge methods
 Enabling innovation and technology
 Enhancing communication and awareness







Institutional Arrangements



Participating in UN-GGIM Activities









UN GeoNow 2024 Overview

Geospatial Application Conference

ESCAP Expert Meeting on Regional Data Hub for DRR and SDGs

DPIDG Global Data Forum

Moganshan Talks

UN Symposium on Geospatial Leadership Development

Geo Expo



UN GeoNow Open Week

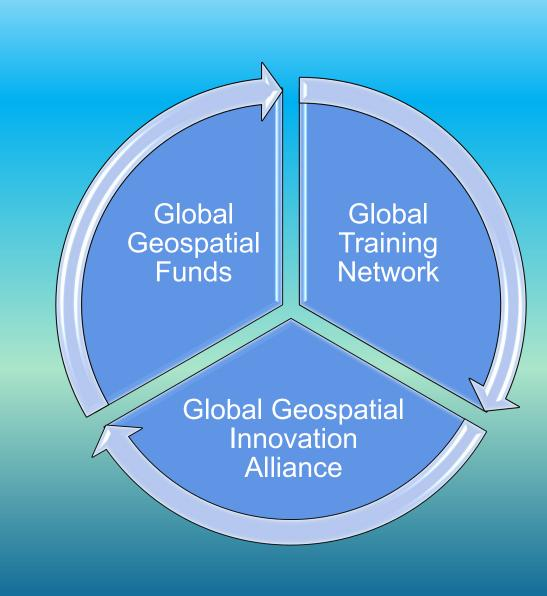
UN GeoNow 2024 Think Tanks Initiatives



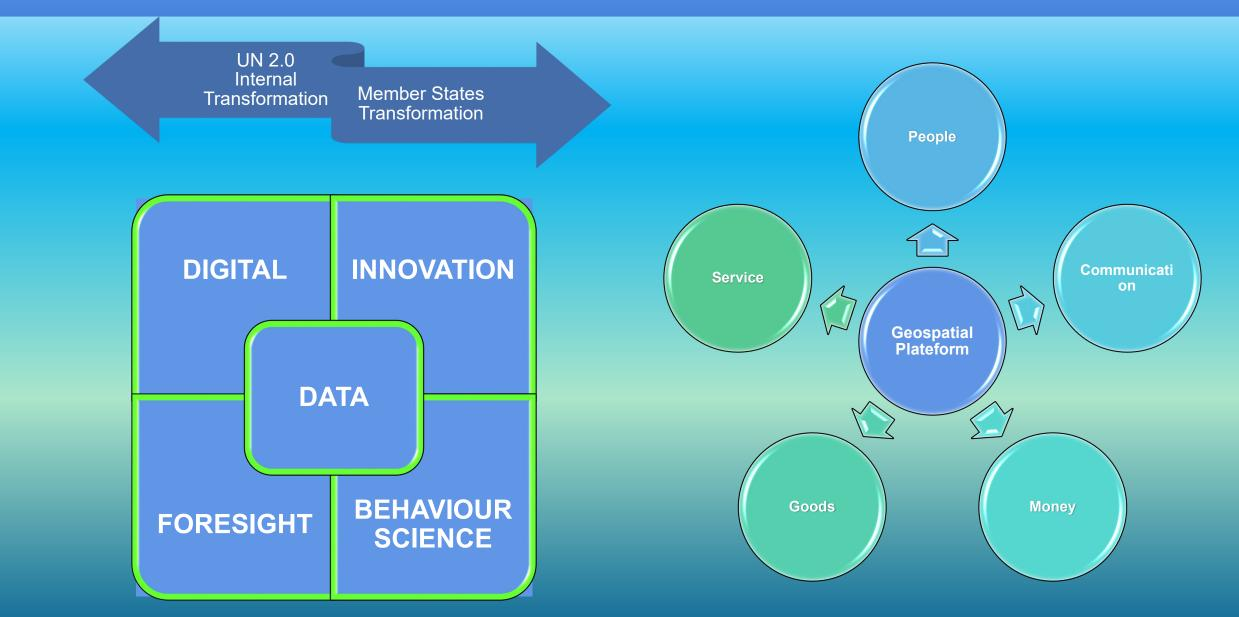
UN GeoNow 2024 Conclusion Remarks

<u>Key Priorities for Future Geospatial</u> <u>Development</u> •Advancement of Geospatial Knowledge •Promotion of Cross-Border Integration •Enhancement of Digital Infrastructure •Capacity-Building for Youth Leadership

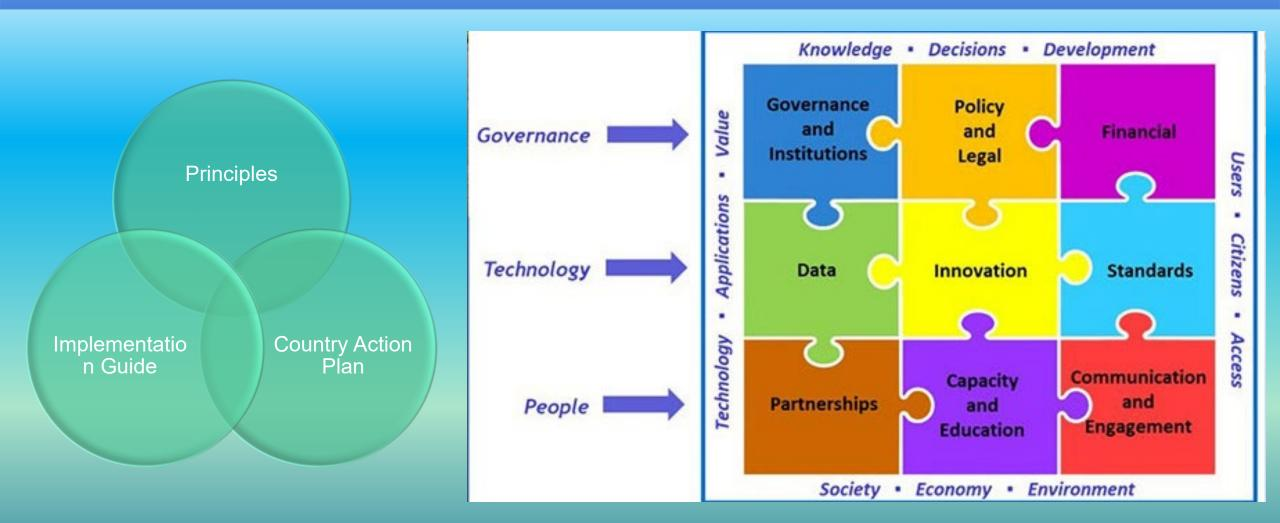




UN 2.0 Need Geospatial Foundation



UN Integrated Geospatial Information Framework

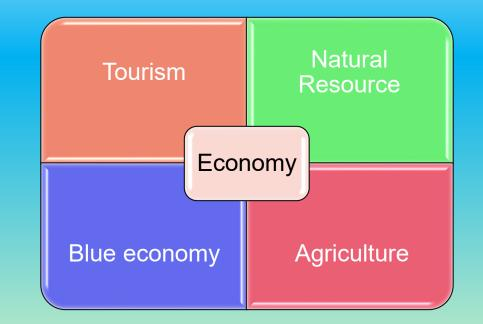


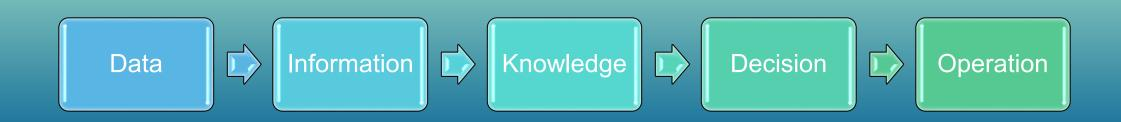
High Level Group on UN-IGIF

Data and Technology for SIDS

IoT and 5G

- Big Data and Data Science
- Block-Chain and Safety
- Algorithm and Platform
- Deep learning and Al

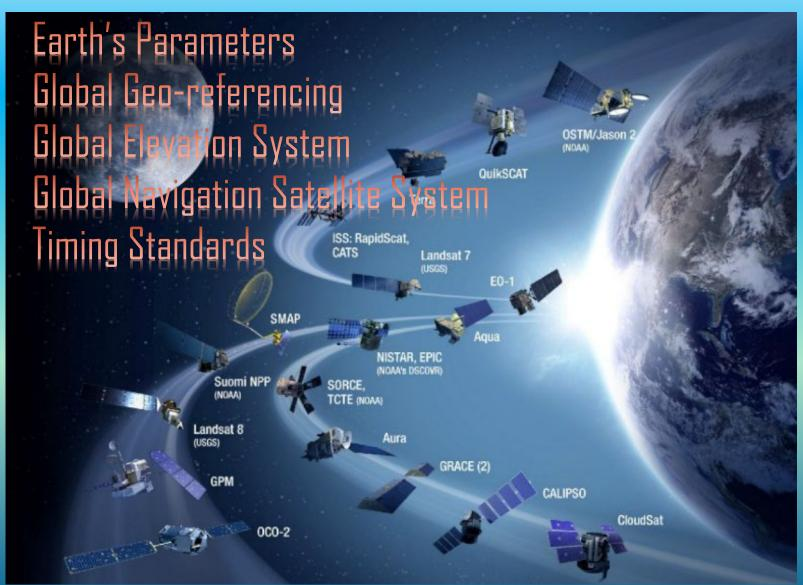




Global Geodetic Framework Linking All





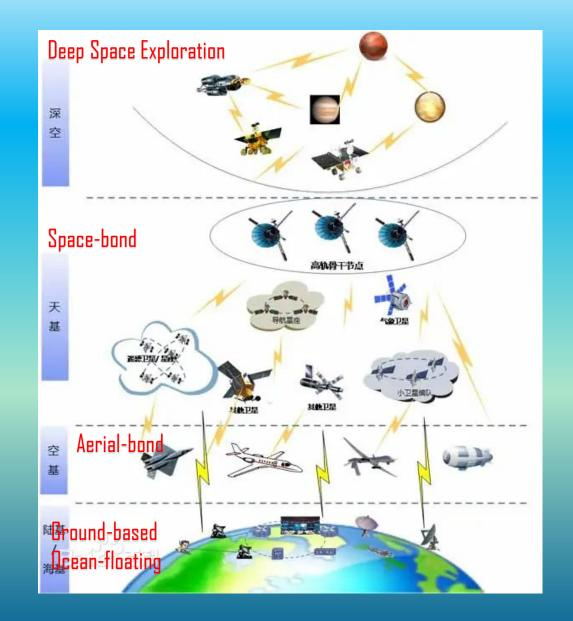


Earth Observation Systems Monitoring Changes





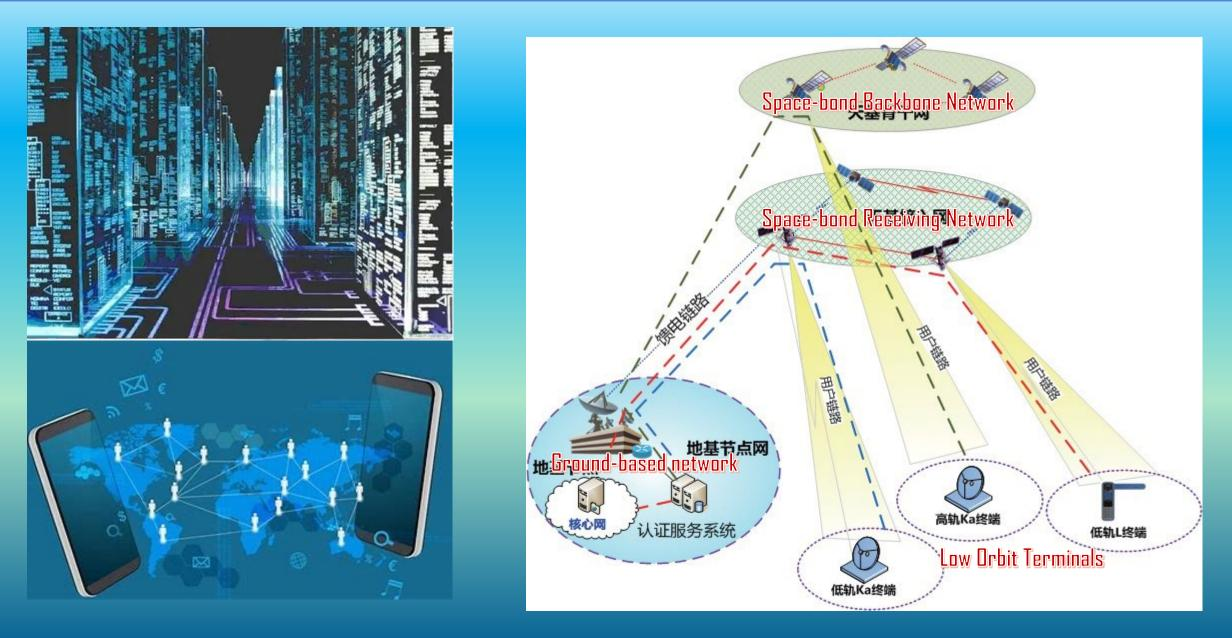




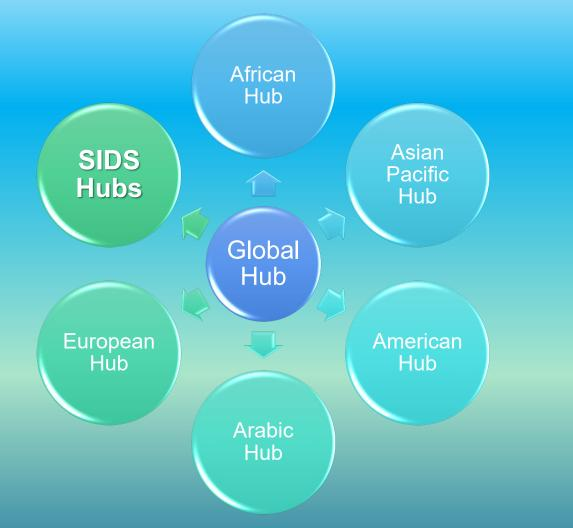




Global Communication Network Uniting All



Geospatial Data Hub Accelerating Applications

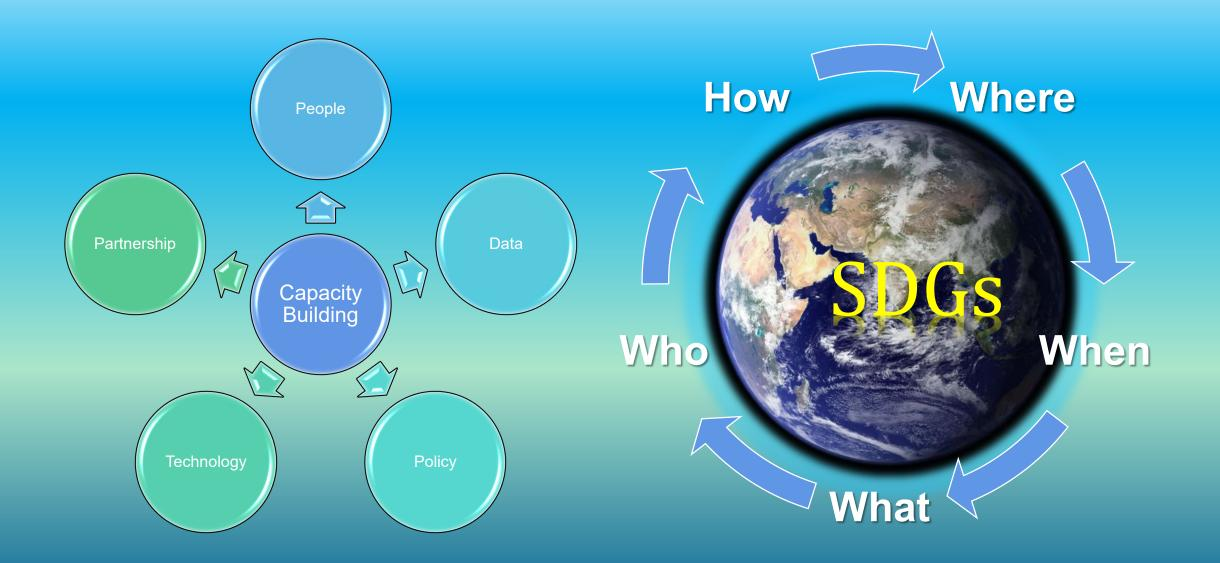


Global Geospatial Knowledge Hub?



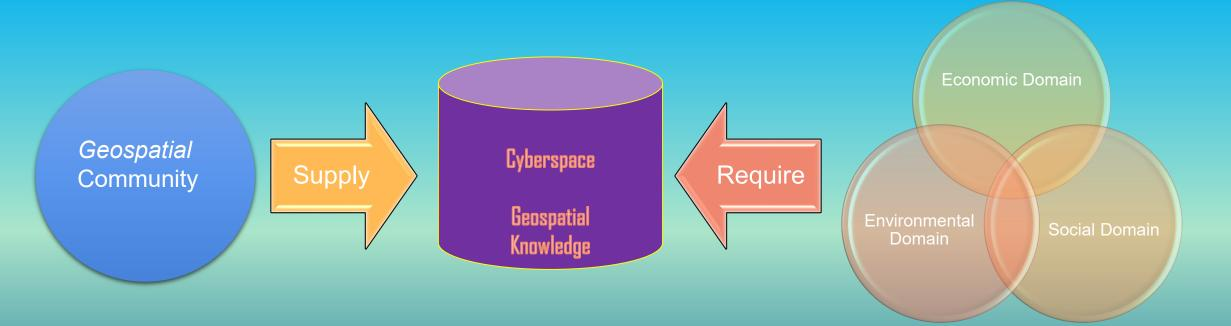
A Global SDG Data Hub / Geo-dashboard

Geospatial Capacity Development Adoption



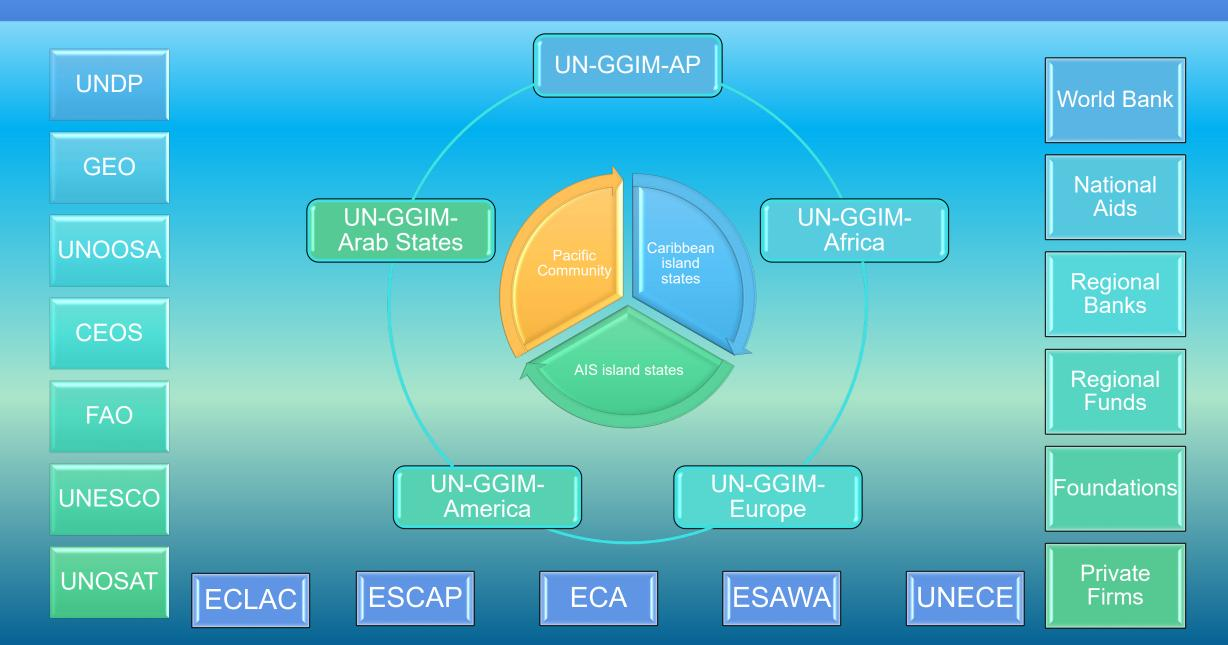
Geospatial Knowledge Innovation and Engagement

Problem >>> Solution

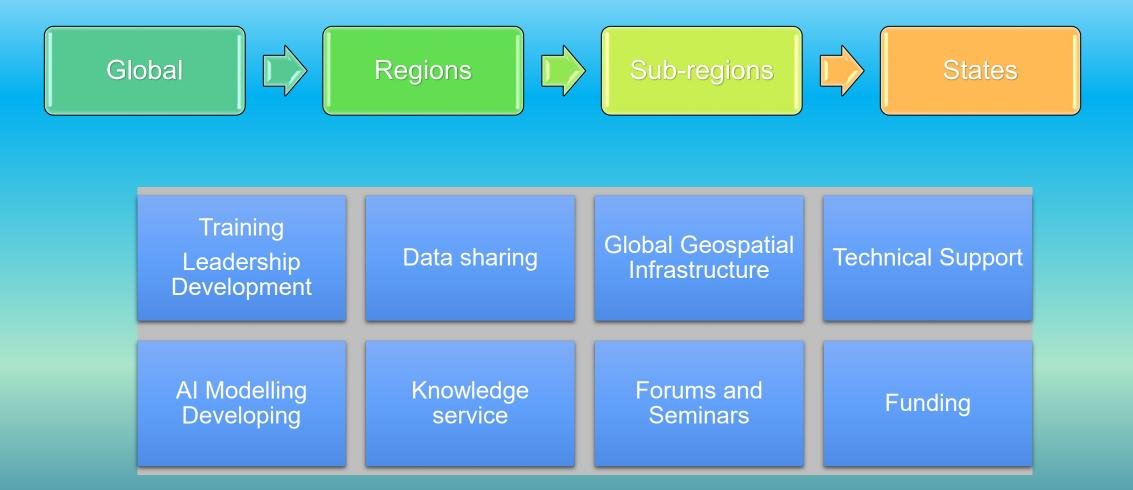


Requirement >>> Innovation

How to Collaborate?



Possible Cooperation between UN-GGKIC and Pacific Community



Let's work together to Increase geospatial capabilities!