

Australian Government Geoscience Australia

Status Report – Engaging one another

Megan Wieczorek Geoscience Australia



Working in Partnership





An Australian Government Initiative


DIGITAL ATLAS OF AUSTRALIA



Digital Atlas of Australia | Made possible by Geoscience Australia

How we connect Australia's data

From silos to synergy



Clearinghouse & Catalogs

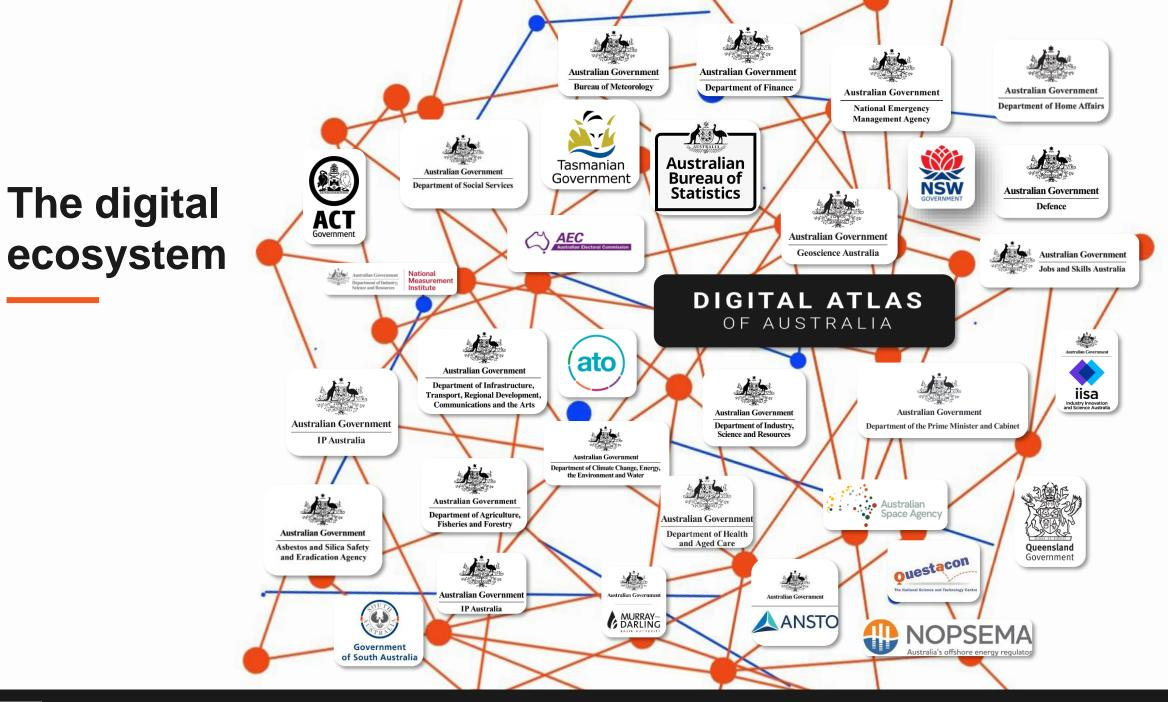
Federated Catalogs

Federated GIS Services-based Analytics-centric

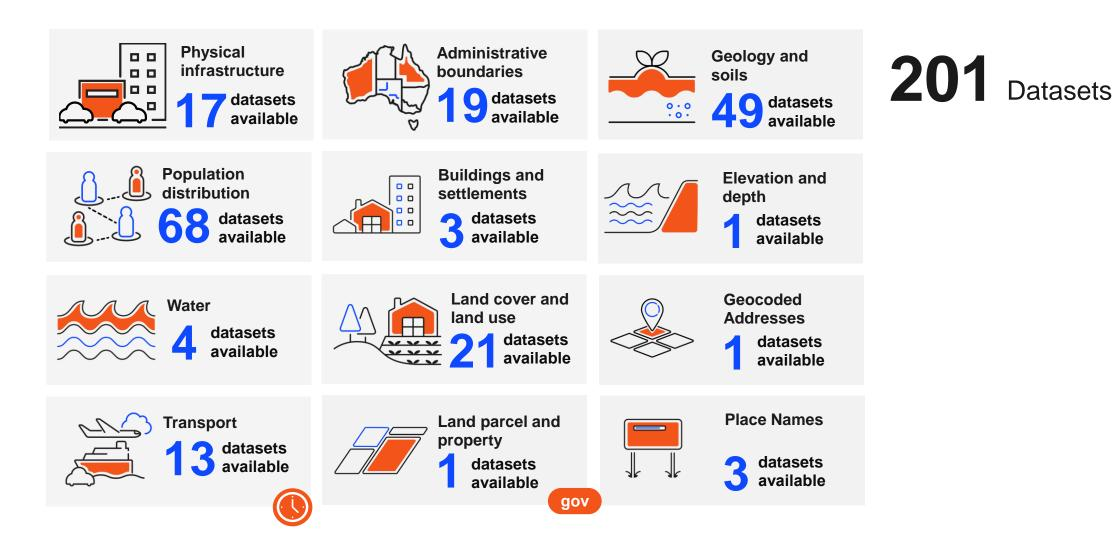
Digital Ecosystem

Search and Discovery

Integration and Use



Trusted national datasets available



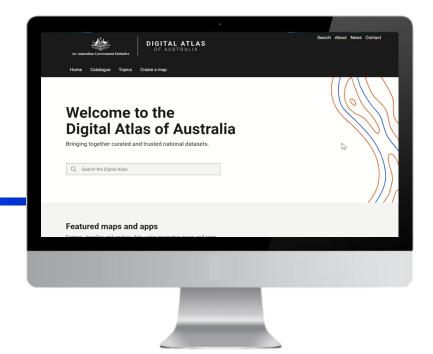
Making data easy to access and use

Meeting the needs of diverse users



Digital Atlas for government

- Authenticated access for government users •
- Restricted information sharing •
- Collaborate, innovate and solve with partners across government in real time



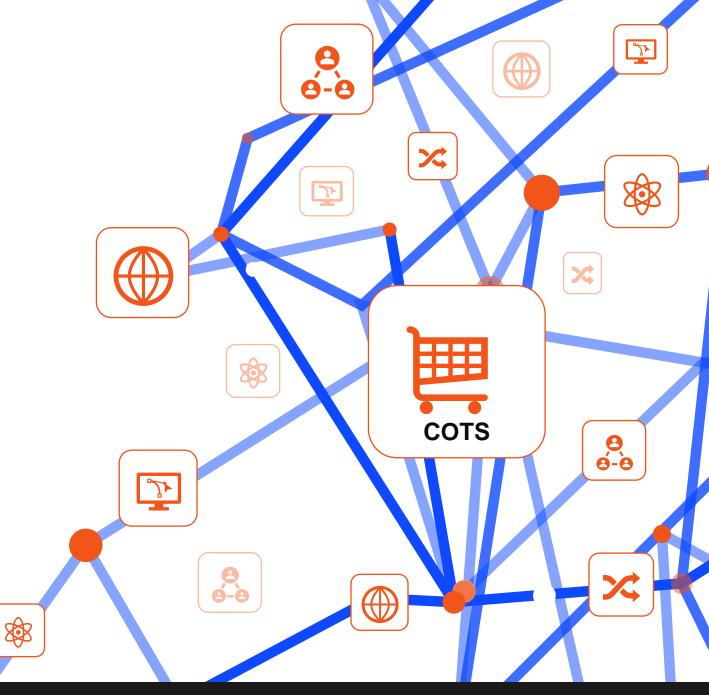
Digital Atlas for everyone

- Curated and trusted data that is publicly available ٠
- Makes it easy to find and use data ٠
- Fuse multiple data publicly available data sets and ٠ even add your own data



Interoperability & collaboration

Ensuring flexibility, accessibility, and sustainability



How we partner across government

Partnership Purposes

The fundamental reasons or goals for which partnerships are formed.

Typically require a long-term or ongoing agreements to be established





Capacity and capability development

Requires a formal agreement such as a Memorandum of Understanding and/or project plan.



Data sharing



Unlock the power of place-based decisions for all Australian's



digital.atlas.gov.au

Made possible by Geoscience Australia

Digital Atlas of Australia | Made possible by Geoscience Australia