## United Nations Regional Committee on Global Geospatial Information Management for the Americas (UN-GGIM: Americas)


Advancing the Implementation of UN-IGIF: Regional support strategies and initiatives



Sofía Nilo Crisóstomo President UN-GGIM: Americas Mexico, January 2024 1

## Guidelines for the UN-GGIM: Americas 2021 – 2025 Workplan

## Guidelines for the UN-GGIM: Americas 2021 – 2025 Workplan









## Guidelines for the UN-GGIM: Americas 2021 – 2025 Workplan

#### Five lines of work

1

Support the implementation of Global Frameworks at the country level

2

Follow up on national geospatial information management processes

3

Strengthen
capacities in all
lines of work
that are
considered a
challenge

4

Increase the collection of information through the management of geospatial knowledge

5

Support the implementation of standards at the national level



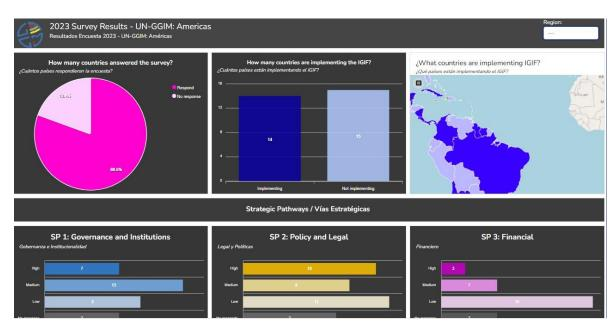
2

## Regional initiatives to support the implementation of UN-IGIF

### Working Group on the Integrated Geospatial Information Framework for the Americas

#### **UN-IGIF** Survey (July-September)

• To know the status of implementation of the framework in the region.



The preparation of the survey was supported by:

- ✓ Members of the UN-IGIFI High Level Group
- **✓** ECLAC

https://idembn.bienes.cl/UNGGIM-Americas/dashboard/364





## Working Group on the Integrated Geospatial Information Framework for the Americas

- Survey for IGIF The objective is to know the status of the implementation of IGIF in the countries.
- In the countries that responded to the survey (29), at least 14 of them are implementing some initiative on the IGIF (48%)
- 79% of those surveyed stated that I had little or no knowledge of the IGIF
- 41% express the need to have support in Training and advice.





https://idembn.bienes.cl/UNGGIM-Americas/dashboard/364



#### Academic Network UN-GGIM: Americas

#### Collaboration with the HLG-IGIF Capacity Development Group

• Participation in the Translation Team of IGIF Documents, being the coordinator of the translation process.



#### **Translation Team**

The Translation Team has the ambition to help promote UN-IGIF documents widely to support better geospatial information management for countries' sustainable development. In as many languages as possible.





Rosario Casanova





#### Academic Network UN-GGIM: Americas

**BELGIUM - Sandrine D'Hoedt** FRENCH TEAM **CANADA** - Eric Loubier KINGDOM OF MOROCCO - Nabila Licer KINGDOM OF SAUDI ARABIA - Mohammad **ARABIC TEAM** Abdoh AlMabrook **UNITED ARAB EMIRATES - Mohamed Gheta** BRAZIL - Rafael Lopes da Silva **PORTUGUESE MOZAMBIQUE - Odete Semiao** 





**TEAM** 

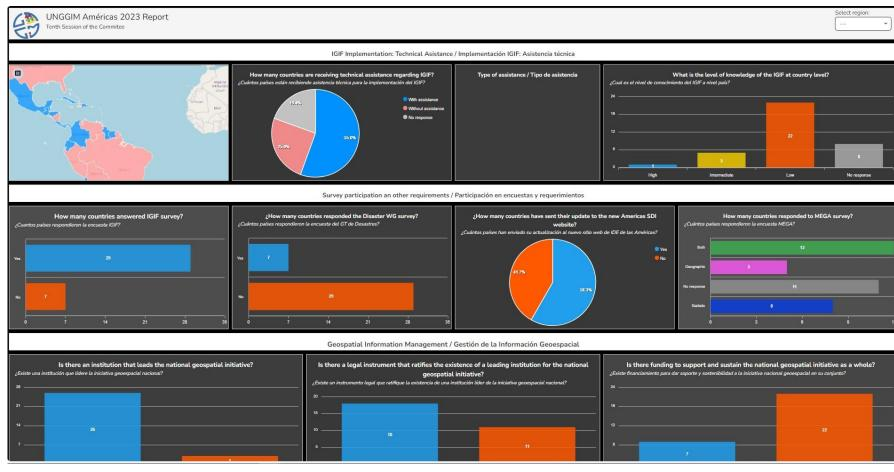
#### National initiatives to promote the UN-IGIF

- Saint Lucia
- Argentina
- Chile
- Guatemala
- Honduras
- Mexico
- Panama





## Comprehensive vision on the implementation of UN-IGIF in the region





# Future regional initiatives to support the implementation of UN-IGIF

## Future regional initiatives to support the implementation of UN-IGIF

- In order to achieve a better understanding of the Integrated Geospatial Information Framework in the countries of the region, 9 workshops will be held during 2024 on each of the strategic paths.
- Strengthen mechanisms to disseminate the initiatives being led by Member States to advance UN-IGIF.
- The Academic Network of the Americas will continue to coordinate the translation of UN-IGIF documents.



#### Thanks for your attention.

