

Agency for Land Administration and management, geodesy and cartography

Ms. Bayarmaa Enkhtur

bayarmaa.e@gazar.gov.mn



Introduction



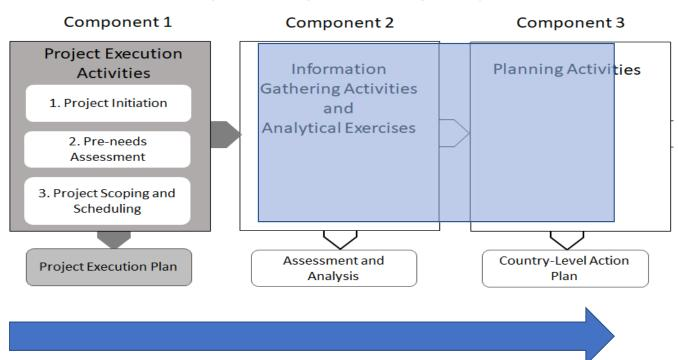
Integrated Geospatial Information Framework

- United Nations 11th Tranche Development Account
 - Project 1819D "Strengthening Geospatial Information Management in Developing Countries towards Implementing the 2030 Agenda for Sustainable Development" in Burkina Faso, Ethiopia, Fiji, Mongolia, Nepal, Kingdom of Tonga
- WB Technical Assistance to the Government of Mongolia for Geospatial information Management
 - National Spatial Data Infrastructure for Mongolia: Socio Economic Impact Analysis
 - within the World Bank Urban, Resilience and Land Global Practice (GPURL), Global Land and Geospatial Unit.
- NSDI Implementation in Mongolia



Project 1819D "Strengthening Geospatial Information Management in Developing Countries towards Implementing the 2030 Agenda for Sustainable Development"

• UN-GGIM Project 1819D "Strengthening Geospatial Information Management in Developing Countries towards Implementing the 2030 Agenda for Sustainable Development"







National Spatial Data Infrastructure for Mongolia: Socio Economic Impact Analysis

- WB Technical Assistance to the Government of Mongolia for Geospatial information Management
 - National Spatial Data Infrastructure for Mongolia: Socio Economic Impact Analysis
 - interviews with more than 25 stakeholder organizations, including Mongolian Government Ministries, agencies, Stateowned enterprises and private sector companies,
 - the team identified over 50 use cases where there are demonstrable benefits from the implementation of GIS technology requiring foundation geospatial data
 - Calculated socio-economic benefits and investment plan





Year	Study	Relates to:	Country	GDP impact
2008	ACII, Tasman	Impact of modern spatial information technologies	Australia	0.6-1.2%
2008	ACIL Tasman, SKM & Ecological Associates	GI contribution to productivity	New Zealand	0.6%
		нийт бүтээгдэ 200тэрбум те байхын зэрэгцээ цэн бүхий ажл	мэдээлэл Монгол хүүнийг (ДНБ) 60 х эгрөгөөр жилд өсг э Цахим Засаглалы ын байр бүтээх бо	кувиар бук өх боломж іг дэмжиж,
	Overa	Geospatial Industry as % of GDP	Global	0.2%
2013				
2013	Indecon	GI Contribution to the economy	Ireland	0.33%





NSDI related activities: Fundamental Geospatial Data Service via GEOPORTAL

geoportal.nsdi.gov.mn



Public base topo map



Land parcels



Transportation network



Boundary/ functional areas



Geodetic reference system



Buildings and settlements



Water



Population



Land use and cover



Geographic names



Elevation and depth



Address



Geology and soil



Orthophotos



Historical, cultural sites



Facility/infrastructure

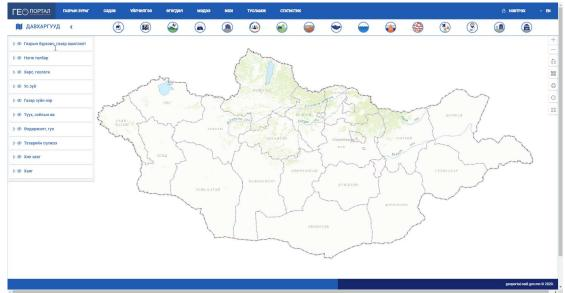




NSDI related activities: Fundamental Geospatial Data Service via GEOPORTAL

geoportal.nsdi.gov.mn











Protection and

Legislation

NSDI related activities: Legal and policy

- Revised and redrafted SPATIAL DATA INFRASTRUCTURE LAW submitted to Cabinet of Gov. of Mongolia
 - SDI and GGIM principles
 - Fundamental data collection, identify single source
 - Geospatial information: timely, reliable, accessible
 - No duplicate effort
 - Common platform for share, distribute, and exchange GI: GEOPLATFORM
 - Coordination among stakeholder: National SDI Commission/committee















NSDI related activities: Land administration system E-GAZAR

www.egazar.gov.mn

PLANNING



INTEGRATED LAND PLANNING – citizen and stakeholder involved

LAND MARKET



Transparent – open land marketing

LAND VALUATION AND TAXATION



Reliable land valuation based on environment and suitability analysis and e-taxation

CADASTRE

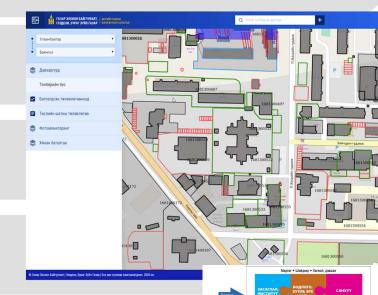


LAND RIGHTS AND REGISTRATION

LAND MONITORING



LAND USE MONITORING





NSDI related activities: **COVID** 19 RESPONSE

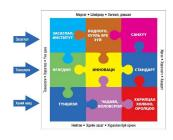
geoportal.nsdi.gov.mn

For an emergency response drill



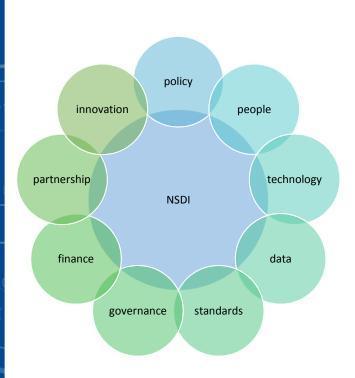


District paper maps





Challenges



- STANDARDS
- Permanent-mandated NSDI body
- Legal framework
- Human resource
- Cross-sector cooperation
- Public-private partnership
- Finance and investment
- Technological advances-inr
- New parliament election

