SECOND PREPARATORY MEETING OF THE PROPOSED UNITED NATIONS COMMITTEE OF EXPERTS ON GLOBAL GEOGRAPHIC INFORMATION MANAGEMENT

Global Geographic Information Management and the Response to Climate Change and the Millennium Development Goals

Prof. Stig Enemark FIG President Aalborg University, Denmark

This FIG position paper draws from the FIG paper IP.6 presented at the 18th UNRCC-AP in Bangkok, 26-29 October 2009. The key position is that in order to meet the challenges of the new millennium there is a need to develop appropriate institutional, legal and technical processes to integrate land administration, cadastre and land registration functions with topographic mapping programs within the context of a wider national strategy for spatial data infrastructure (SDI). This should be reflected within the UN strategy for Global Geographic Information Management.

SUMMARY

All countries have to deal with the management of land. They have to deal with the four functions of land tenure, land value, land use, and land development in some way or another. A country's capacity may be advanced and combine all the activities in one conceptual framework supported by sophisticated ICT models. More likely, however, capacity will involve very fragmented and basically analogue approaches.

Land Administration Systems are the basis for conceptualizing rights, restrictions and responsibilities related to people, policies and places. Property rights are normally concerned with ownership and tenure whereas restrictions usually control use and activities on land. Responsibilities relate more to a social, ethical commitment or attitude to environmental sustainability and good husbandry.

This paper provides an overall understanding of the land management paradigm towards spatially enabled government. Place matters! Everything happens somewhere. If we can understand more about the nature of "place" where things happen, and the impact on the people and assets on that location, we can plan better, manage risk better, and use our resources better.

The linkage between climate change adaptation and sustainable development should be self evident. Measures for adaptation to climate change and disaster risk management must be integrated into strategies for poverty reduction to ensure sustainable development and for meeting the Millennium Development Goals. The land management perspective and the operational component of land administration systems therefore need high-level political support and recognition.

1. THE GLOBAL AGENDA

The eight Millennium Development Goals (MDGs) form a blueprint agreed to by all the world's countries and the world's leading development institutions. The first seven goals are mutually reinforcing and are directed at reducing poverty in all its forms. The last goal - global partnership for development - is about the means to achieve the first seven. These goals are now placed at the heart of the global agenda. To track the progress in achieving the MDGs a framework of targets and indicators is developed. This framework includes 18 targets and 48 indicators enabling the ongoing monitoring of the progress that is reported on annually (UN, 2000).

Land professionals – such as surveyors and other geospatial professionals – have a key role to play driving land administration systems in support of efficient land markets and effective land-use management. These functions underpin development and innovation and form a kind of "backbone" in society that supports social justice, economic growth, and environmental sustainability. Simply, no development will take place without having a spatial dimension, and no development will happen without the footprint of the land professionals.

| Goal 1: Eradicate extreme poverty and hunger |
|--|
| Goal 2: Achieve universal primary education |
| Goal 3: Promote gender equality and empower women |
| Goal 4: Reduce child mortality |
| Goal 5: Improve maternal health |
| Goal 6: Combat HIV/AIDS, malaria and other diseases |
| Goal 7: Ensure environmental sustainability |
| Goal 8: Develop a Global Partnership for Development |

Figure 1. The Eight Millennium Development Goals

The MDGs represent a wider concept or a vision for the future, where the contribution of the global surveying community is central and vital. This relates to the areas of providing the relevant geographic information in terms of mapping and databases of the built and natural environment, and also providing secure tenure systems, systems for land valuation, land use management and land development. These aspects are all key components within the MDGs.

The global challenge can be displayed through a map of the world (figure 2) where the territory size shows the proportion of world wide wealth based on the Gross Domestic Product. In surveying terms, the real challenge of the global agenda is about bringing this map back to scale.

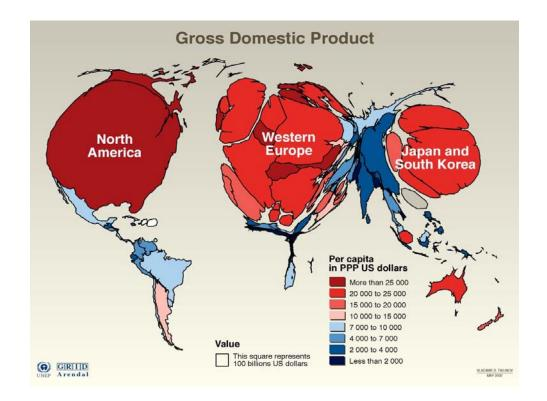


Figure 2. Map of the world where the territory size is shown based on the Gross Domestic Product.

(Source: UNEP).

In a global perspective the areas of surveying and land administration are basically about *people, politics*, and *places*. It is about *people* in terms human rights, engagement and dignity; it is about *politics* in terms of land policies and good government; and it is about *places* in terms of shelter, land and natural resources (Enemark, 2006).

The key challenges of the new millennium are clearly listed already. They relate to climate change; food shortage; energy scarcity; urban growth; environmental degradation; and natural disasters. These issues all relate to governance and management of land. Land governance is a cross cutting activity that will confront all traditional "silo-organised" land administration systems.

This paper will focus on spatially enabled land governance and its relevance in responding to climate change and disaster risk management.

2. LAND GOVERNANCE

Arguably sound land governance is the key to achieve sustainable development and to support the global agenda set by adoption of the Millennium Development Goals (MDGs). Land governance is about the policies, processes and institutions by which land, property and natural resources are managed. This includes decisions on access to land, land rights, land use, and land development. Land governance is basically about determining and implementing sustainable land policies. Such a global perspective for Land Governance or Land Management is shown in figure 3.

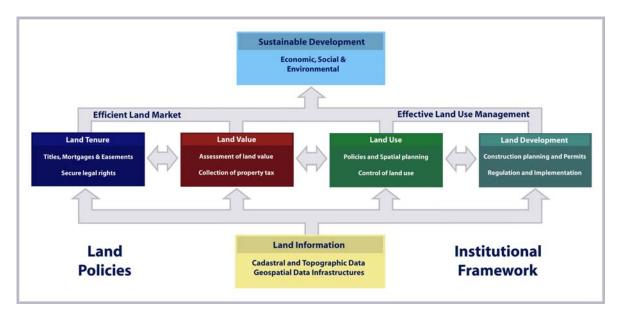


Figure 3. A Global Land Management Perspective (Enemark, 2004).

Land governance and management covers all activities associated with the management of land and natural resources that are required to fulfil political and social objectives and achieve sustainable development. Land management requires inter-disciplinary skills that include technical, natural, and social sciences. The operational component of the land management concept is the range of land administration functions that include the areas of land tenure (securing and transferring rights in land and natural resources); land value (valuation and taxation of land and properties); land use (planning and control of the use of land and natural resources); and land development (implementing utilities, infrastructure, construction planning, and schemes for renewal and change of existing land use).

Land administration systems (LAS) are the basis for conceptualizing rights, restrictions and responsibilities. Property rights are normally concerned with ownership and tenure whereas restrictions usually control use and activities on land. Responsibilities relate more to a social, ethical commitment or attitude to environmental sustainability and good husbandry. In more generic terms, land administration is about managing the relations between people, policies and places in support of sustainability and the global agenda set by the MDGs.

2.1 Property Rights

In the Western cultures it would be hard to imagine a society without having property rights as a basic driver for development and economic growth. Property is not only an economic asset. Secure property rights provide a sense of identity and belonging that goes far beyond and underpins the values of democracy and human freedom. Historically, however, land rights evolved to give incentives for maintaining soil fertility, making land-related investments, and managing natural resources sustainably. Therefore, property rights are normally managed well in modern economies. The main rights are ownership and long term leasehold. These rights are typically managed through the cadastral/land registration systems developed over centuries. Other rights such as easements and mortgage are often included in the registration systems.

The formalized western land registration systems are basically concerned with identification of legal rights in support of an efficient land market, while the systems do not adequately address the more informal and indigenous rights to land that is found especially in developing countries where tenures are predominantly social rather than legal. Therefore, traditional cadastral systems can not adequately supply security of tenure to the vast majority of the low income groups and/or deal quickly enough with the scale of urban problems. A new and innovative approach is found in the continuum of land rights (including perceived tenure, customary, occupancy, adverse possession, group tenure, leases, freehold) where the range of possible forms of tenure is considered as a continuum from informal towards more formal land rights and where each step in the process of securing the tenure can be formalised (UN-Habitat, 2008b).

2.2 Property Restrictions

Land-use planning and restrictions are becoming increasingly important as a means to ensure effective management of land-use, provide infrastructure and services, protect and improve the urban and rural environment, prevent pollution, and pursue sustainable development. Planning and regulation of land activities cross-cut tenures and the land rights they support. How these intersect is best explained by describing two conflicting points of view – the free market approach and the central planning approach.

The free market approach argues that land owners should be obligated to no one and should have complete domain over their land. In this extreme position, the government opportunity to take land (eminent domain), or restrict its use (by planning systems), or even regulate how it is used (building controls) should be non-existent or highly limited.

The central planning approach argues that the role of a democratic government includes planning and regulating land systematically for public good purposes. In these jurisdictions the historical assumption that a land owner could do anything than was not expressly forbidden by planning regulations changed into the different principle that land owners could do only what was expressly allowed, everything else being forbidden. The tension between these two points of view is especially felt by nations seeking economic security. The question however is how to balance owners' rights with the necessity and capacity of the government to regulate land use and development for the best of the society. The answer to this is found in a country's land policy which should set a reasonable balance between the ability of land owners to manage their land and the ability of the government to provide services and regulate growth for sustainable development. This balance is a basis for achieving sustainability and attaining the MDGs.

Informal development may occur in various forms such as squatting where vacant stateowned or private land is occupied and used illegally for housing or any construction works without having formal permission from the planning or building authorities. Such illegal development could be significantly reduced through government interventions supported by the citizens. Underpinning this intervention is the concept of integrated land-use management as a fundamental means to support sustainable development, and at the same time, prevent and legalise informal development (Enemark and McLaren, 2008).

2.3 Property Responsibilities

Property responsibilities are culturally based and relate to a more social, ethical commitment where individuals and other actors are supposed to treat land and property in a way that conform to cultural traditions and ways of good ethical behaviour. This relates to what is accepted both legally and socially. Therefore, the systems for managing the use of land vary throughout the world according to historical development and cultural traditions. More generally, the human kind to land relationship is to some extent determined by the cultural and administrative development of the country or jurisdiction.

Social responsibilities of land owners have a long heritage in Europe. In Germany, for example, the Constitution is insisting on the land owner's social role. In general, Europe is taking a comprehensive and holistic approach to land management by building integrated information and administration systems. Other regions in the world such as Australia creates separate commodities out of land, using the concept of "unbundling land rights", and is then adapting the land administration systems to accommodate this trading of rights without any national approach.

3. THE LAND MANAGEMENT PARADIGM

Land management underpins distribution and management of a key asset of any society namely its land. For western democracies, with their highly geared economies, land management is a key activity of both government and the private sector. Land management, and especially the central land administration component, aim to deliver efficient land markets and effective management of the use of land in support of economic, social, and environmental sustainability. The land management paradigm as illustrated in figure 4 below allows everyone to understand the role of the land administration functions (land tenure, land value, land use, and land development) and how land administration institutions relate to the historical circumstances of a country and its policy decisions. Importantly, the paradigm provides a framework to facilitate the processes of integrating new needs into traditionally organised systems without disturbing the fundamental security these systems provide.

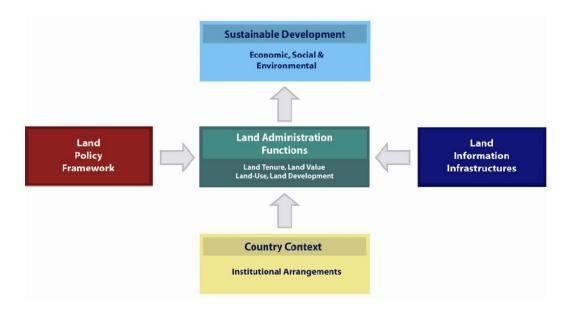


Figure 4. The land management paradigm (Enemark, 2004)

Sound land management requires operational processes to implement land policies in comprehensive and sustainable ways. Many countries, however, tend to separate land tenure rights from land use opportunities, undermining their capacity to link planning and land use controls with land values and the operation of the land market. These problems are often compounded by poor administrative and management procedures that fail to deliver required services. Investment in new technology will only go a small way towards solving a much deeper problem: the failure to treat land and its resources as a coherent whole.

3.1 Hierarchy of land issues

The response to change pressures in any particular jurisdiction will depend on how local leaders understand the vision. While the larger theoretical framework described above is futuristic for many countries, they must still design their land administration systems around the land management paradigm. A simple entry point showing how to do this uses a hierarchy of land issues in figure 5 showing how the concepts involved in the paradigm fit together in a hierarchical manner ranging from land policies to the land parcel.

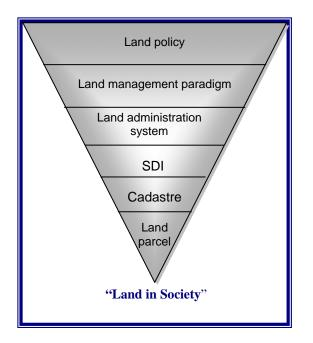


Figure 5. Hierarchy of land issues (Williamson, Enemark, Wallace, Rajabifjard, 2009)

Land Policy determines values, objectives and the legal regulatory framework for management of a society's major asset, its land.

Land Management includes all activities associated with the management of land and natural resources that are required to achieve sustainable development. These activities include the core land administration functions: land tenure, land value, land use and land development.

The Land Administration System provides the infrastructure for implementation of land policies and land management strategies, and underpins the operation of efficient land markets and effective and use management.

The **Spatial Data Infrastructure** provides access to and interoperability of the cadastral information and other land information.

The **Cadastre** provides the spatial integrity and unique identification of every land parcel usually through a cadastral map updated by cadastral surveys. The parcel identification provides the link for securing land rights and controlling land use.

The **Land Parcel** is the key object for identification of land rights and administration of restrictions and responsibilities in the use of land. The land parcel simply links the system with the people.

The hierarchy illustrates the complexity of organizing policies, institutions, processes, and information for dealing with land in society. But it also illustrates an orderly approach represented by the six levels. This conceptual understanding provides the overall guidance for building LAS in any society, no matter the level of development. The hierarchy also provides guidance for adjustment or reengineering of existing LAS. This process of adjustment should be based on constant monitoring of the results of the land administration and land management activities. The land policies may then be revised and adapted to meet the changing needs in society. The change of land policies will require adjustment of the LAS processes and practices that, in turn, will affect the way land parcels are held, assessed, used, or developed.

4. SPATIALLY ENABLED GOVERNMENT

Place matters! Everything happens somewhere. If we can understand more about the nature of "place" where things happen, and the impact on the people and assets on that location, we can plan better, manage risk better, and use our resources better (Communities and Local Government, 2008). Spatially enabled government is achieved when governments use **place** as the key means of organising their activities in addition to information, and when location and spatial information are available to citizens and businesses to encourage creativity.

New distribution concepts such as Google Earth provide user friendly information in a very accessible way. We should consider the option where spatial data from such concepts are

merged with built and natural environment data. This unleashes the power of both technologies in relation to emergency response, taxation assessment, environmental monitoring and conservation, economic planning and assessment, social services planning, infrastructure planning, etc. This also include designing and implementing a suitable service oriented IT-architecture for organising spatial information that can improve the communication between administrative systems and also establish more reliable data based on the use of the original data instead of copies.

Spatial enablement offers opportunities for visualisation, scalability, and user functionalities. This is related to institutional challenges with a range of stakeholder interests. This includes Ministries/Departments such as: Justice; Taxation; Planning; Environment; Transport; Agriculture; Housing; Regional and Local Authorities; Utilities; and civil society interests such as businesses and citizens. Creating awareness of the benefits of developing a shared platform for Integrated Land Information Management takes time. The Mapping/Cadastral Agencies have a key role to play in this regard. The technical core of Spatially Enabling Government is the spatially enabled cadastre.

4.1 Significance of the Cadastre

The land management paradigm makes a national cadastre the engine of the entire LAS, underpinning the country's capacity to deliver sustainable development. The role of the cadastre as the engine of LAS is neutral in terms of the historical development of any national system, though systems based on the German and Torrens approaches, are much more easily focused on land management than systems based on the French/Latin approach. The cadastre as an engine of LAS is shown diagrammatically in figure 6.

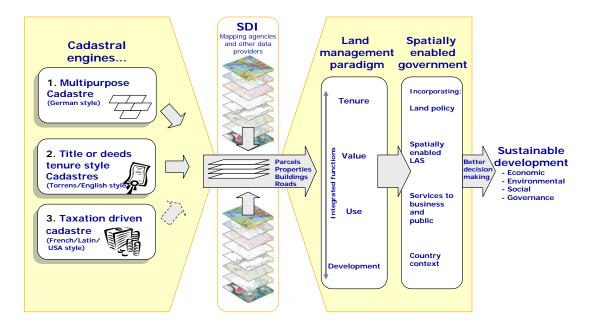


Figure 6. Significance of the Cadastre (Williamson, Enemark, Wallace, Rajabifard, 2009)

The diagram highlights the usefulness of the large scale cadastral map as a tool by exposing its power as the representation of the human scale of land use and how people are connected to their land. The digital cadastral representation of the human scale of the built environment, and the cognitive understanding of land use patterns in peoples' farms, businesses, homes, and other developments, then form the core information sets that enable a country to build an overall administrative framework to deliver sustainable development.

The diagram demonstrates that the cadastral information layer cannot be replaced by a different spatial information layer derived from geographic information systems (GIS). The unique cadastral capacity is to identify a parcel of land both on the ground and in the system in terms that all stakeholders can relate to, typically an address plus a systematically generated identifier (given addresses are often duplicated or are otherwise imprecise). The core cadastral information of parcels, properties and buildings, and in many cases legal roads, thus becomes the core of SDI information, feeding into utility infrastructure, hydrological, vegetation, topographical, images, and dozens of other datasets.

4.2 Good governance

Governance refers to the manner in which power is exercised by governments in managing a country's social, economic, and spatial recourses. It simply means: the process of decision-making and the process by which decisions are implemented. This indicates that government is just one of the actors in governance. The concept of governance includes formal as well as informal actors involved in decision-making and implementation of decisions made, and the formal and informal structures that have been set in place to arrive at and implement the decision. Good governance is a qualitative term or an ideal which may be difficult to achieve. The term includes a number of characteristics: (adapted from FAO, 2007):

- Sustainable and locally responsive: It balances the economic, social, and environmental needs of present and future generations, and locates its service provision at the closest level to citizens.
- Legitimate and equitable: It has been endorsed by society through democratic processes and deals fairly and impartially with individuals and groups providing non-discriminatory access to services.
- Efficient, effective and competent: It formulates policy and implements it efficiently by delivering services of high quality
- **Transparent, accountable and predictable:** It is open and demonstrates stewardship by responding to questioning and providing decisions in accordance with rules and regulations.
- Participatory and providing security and stability: It enables citizens to participate in government and provides security of livelihoods, freedom from crime and intolerance.
- **Dedicated to integrity:** Officials perform their duties without bribe and give independent advice and judgements, and respects confidentiality. There is a clear separation between private interests of officials and politicians and the affairs of government.

Once the adjective "good" is added, a normative debate begins. In short: sustainable development is not attainable without sound land administration or, more broadly, sound land management.

5. CLIMATE CHANGE

The UN secretary general Ban Ki-moon has stated that "climate change is the defining challenge of our time". He said that combining the impacts of climate change with the current global financial crisis we risk that all the efforts that have been made by countries to meet the Millennium Development Goals and to alleviate poverty, hunger and ill health will be rolled back. It is clear that those who suffer the most from the increasing signs of climate change are the poor. Those that contributed the least to this planetary problem continue to be disproportionately at risk (Ban Ki-moon, 2009).

On the other hand the global challenge of climate change also provides a range of opportunities. The Executive Director of UN-Habitat Dr. Anna Tibaijuka have said (Urban World, March 2009) that prevention of climate change can be greatly enhanced through better land–use planning and building codes so that cities keep their ecological footprint to the minimum and make sure that their residents, especially the poorest, are protected as best as possible against disaster. This also relates to the fact that some 40 percent of the worlds population lives less than 100 km from the coast mostly in big towns and cities. A further 100 million people live less than one metre above man sea level.

"Warming of the climate system is unequivocal, as is now evident from observations of increases in global average air and ocean temperatures, widespread melting of snow and ice, and the rising of the global average sea level" (IPCC, 2007). The science is confirmed and leaves no doubt – climate change is real, and it is already happening. Various scenarios (Figure 7) show the impact on freshwater resources, ecosystems, food and forests, coastal areas, industry and society, and health.

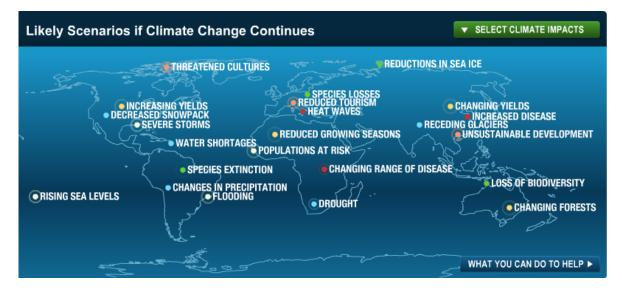


Figure 7. Examples of climate change impacts, adaptation and vulnerability. Based on IPCC, 2007. http://environment.nationalgeographic.com/environment/global-warming/gw-impacts-interactive.html

Adaptation to and mitigation of climate change, by their very nature, challenge professionals in the fields of land use, land management, land reform, land tenure and land administration to incorporate climate change issues into their land policies, land policy instruments and facilitating land tools (Molen, v. d. P., 2009).

More generally, sustainable land administration systems should serve as a basis for climate change adaptation and mitigation. The management of natural disasters resulting from climate change can also be enhanced through building and maintenance of appropriate land administration systems. Climate change increases the risks of climate-related disasters, which cause the loss of lives and livelihoods, and weaken the resilience of vulnerable ecosystems and societies. The interaction between climate change, ecosystem degradation and increased disaster risk is shown in figure 8.

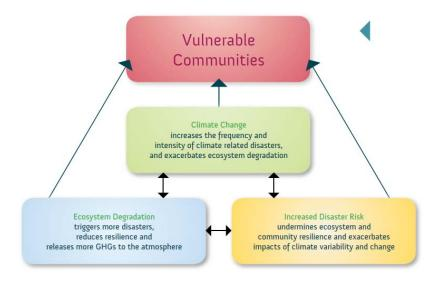


Figure 8. The interaction between climate change, ecosystem degradation and disaster risk (Source: UNEP, 2009)

Climate change mitigation refers to efforts and means for reducing the anthropogenic drivers such as greenhouse gas emissions from human activities – especially by reducing emission of carbon dioxide (CO2) related to use of fossil fuel. These emissions steam from consumption that of course tends to be higher in rich industrialized countries. For instance, the megacity of Sao Paulo in Brazil produces one-tenth the emissions of San Diego in the United States, even through the latter is only one-quarter the size of the former (UN-Habitat, 2008a). However, the impact of this high level consumption in terms of global warming, tend to be worse for the poorest countries who do not have the resources for protection against the consequences such as possible sea-level rise, drought, floods, ect.

Vulnerable countries such as Bangladesh, and most small island states therefore often claim to be the victim of climate change "crimes" caused by the richer part of the world. This issue of global responsibility is in the heart of the current climate change agenda. Bangladesh, for example, is one of the world's poorest nations and also the country most vulnerable to sea-level rise. A sea-level rise of 1.5 meters will affect about 22,000 km2 and 17 million people that is 15% of the total population. Another example is the Himalayan counties like Nepal and Bhutan facing the risk of short-term climate change disasters, such as glacier lake outburst floods and also long-term projected decrease in water supply.

Loss of healthy life years as a result of global environmental change is predicted to be 500 times greater in poor African populations than in European populations. This global inequity is well presented in figure 9 showing at the top the world in terms of carbon emissions; and at the bottom the world in terms of increased mortality from climate change.

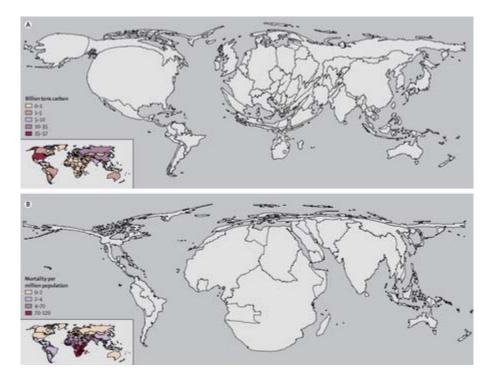


Figure 9. The world in terms of carbon emissions (top) and increased mortality (bottom) http://voices.washingtonpost.com/ezra-lein/2009/05/why_should_america_prevent_cli.html

5.1 Land administration systems in support of climate change adaptation.

The discussion above calls for mitigation of climate change through measures to be agreed by the developed countries such as setting targets for decreasing the emissions of carbon dioxide (CO2) related to use of fossil fuel. This is a key objective of the upcoming Climate Summit in Copenhagen in December 2009 and is likely to be the biggest trade off issue at the global agenda at this early stage of the new millennium. On the other hand, no matter what will be the outcome of the Climate Summit there is a need to develop relevant means and measures for adaptation to climate change both in the developing and the developed world. Adaptation to climate change can be achieved to a large extent through building sustainable and spatially enabled land administration systems. This should enable control of access to land as well as control of the use of land. Such integrated land administration systems should include the perspective of possible future climate change and any consequent natural disasters. The systems should identify all prone areas subject to sea-level rise, drought, flooding, fires, etc. as well as measures and regulations to prevent the impact of predicted climate change.

Key policy issues to be addressed should relate to protecting the citizens by avoiding concentration of population in vulnerable areas and improving resilience of existing ecosystems to cope with the impact of future climate change. Building codes may be essential in some areas to avoid damage e.g. in relation to flooding and earthquakes. Issues may also relate to plans for replacement existing settlements as an answer to climate change impacts.

The measures of building integrated and spatially enabled land information systems does not necessarily relate to the inequity between the developed and less developed countries. Implementation of such systems will benefit all countries throughout the globe.

Therefore, the integrated land administration systems should, in addition to appropriate registration of land tenure and cadastral geometry, include additional information that is required about environmental rating of buildings, energy use, and current and potential land use related to carbon stock potential and greenhouse gases emissions.

This also relates to the fact that climate change is not a geographical local problem that can be solved by local or regional efforts alone. To address climate change, international efforts must integrate with local, national, and regional abilities (Chiu, 2009).

More generally, climate change adaption should link into sustainable development. The MDGs are the latest international articulation of approaching poverty eradication and related goals in the developing world. Economic growth is necessary for poverty reduction and promoting other millennium goals. For environmentally sustainable economic growth and social progress, development policy issues must inform the work of the climate change community such as the two communities bring their perspectives to bear on the formulation and implementation of integrated approaches and processes that recognise how persistent poverty and environmental needs exacerbate the adverse consequences of climate change (IPCC, 2007).

In short, the linkage between climate change adaptation and sustainable development should be self evident. Measures for adaptation to climate change will need to be integrated into strategies for poverty reduction to ensure sustainable development.

6. NATURAL DISASTER PREVENTION AND MANAGEMENT

Sustainable and spatially enabled land administration systems also play a key role with regard to prevention, mitigation and management of natural disasters This role is further increasing due to the increasing frequency of disasters world wide. The total number of disasters (such as drought, earthquake, flood, slide, volcanic eruption, hurricane, etc.) has increased from about 150 in 1980 to more than 400 in 2000. Much of the increase is probably due to significant improvements in information access, but the number of floods and cyclones being reported is still rising compared to earthquakes. This of course leaves the question of the impact of global warming. Also, the humanitarian as well as economic impact of disasters is significant. In the USA, for example, more than 90 weather disasters have occurred the last 30 years with the total costs exceeding 700 billion USD (figure 10).

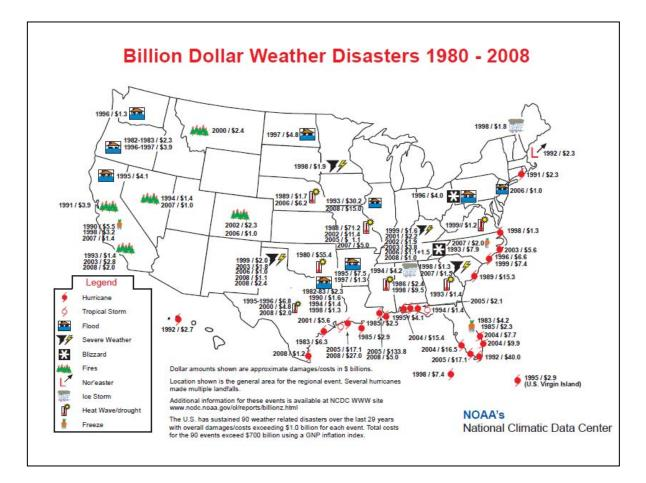


Figure 10. Billion dollar whether disaster in the USA 1980-2008. (Source: NOAA)

Due to the increasing frequency of disasters worldwide, a lot of international organizations, governments and NGOs like FIG (the International Federation of Surveyors) are upgrading the priority of disaster risk management for policy, and are developing techniques and tools for disaster risk management such as UN/ISDR (2004), FIG (2006) and RICS (2009).

Generally, the disaster risk management process (cycle) is composed of the following main elements:

- Risk identification and vulnerability assessment
- Risk prevention and mitigation measures
- Disaster preparedness
- Disaster event and emergency relief
- Early recovery/transition
- Reconstruction
- Review and ongoing risk reduction

The above components are shown in figure 11 as an ongoing circle of activities related to the situation before (risk identification, prevention, preparedness), during (emergency relief) and after a disaster (recovery, reconstruction) where the latter should then feed back into improving the resilience of vulnerable communities and reduce future risks leading towards sustainable development.

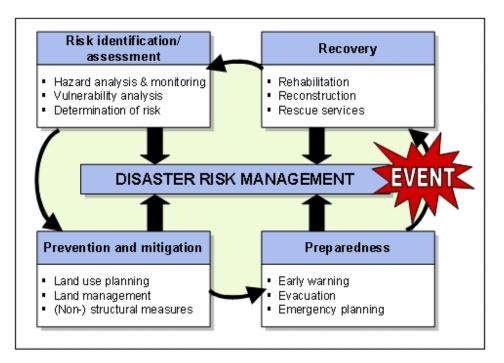


Figure 11. Key elements of disaster risk management (FIG, 2006)

There is wisdom in the statement (2004) of Kofi Annan, the former UN Secretary General: "While many people are aware of the terrible impact of disasters throughout the world, few realise this is a problem that we can do something about."

6.1 Land administration systems in support of natural disaster risk management

Sustainable land administration systems should include a range of issues and measures relevant to disaster risk management.

Disaster risks must be identified as area zones in the land use plans and land information systems with the relevant risk assessments and information attached. Such disaster risk zones may relate to sea level rise, earthquakes, volcano eruption, flooding, draught, hurricanes, etc, and the information should relate to the predicted risks as known through statistics and positioning measurement systems. By combining the disaster risk information with the relevant information on land tenure, land value, and land use the necessary risk prevention and mitigation measures can be identified and assessed in relation to legal, economic, physical, and social consequences. E.g. measures to prevent collapse of buildings in vulnerable earthquake zones. Ideally, disaster risk management should be an integrated part of land use planning and land management.

In disaster zones relevant measures should be taken to build the preparedness for managing any disaster events. Land issues are an important component in the emergency relief phase. Land is necessary for emergency shelter and protection of displaced persons, and the selection of sites for emergency shelter can lead to long term conflict or tenure insecurity. Land is also necessary for restoration of livelihoods, and land grabbing after a disaster is a key risk to effective protection and emergency shelter activity. Humanitarian actors are therefore confronted with land issues as they undertake emergency shelter and protection activity.

Sustainable land administration systems provide clear identification of the individual land parcels and land rights attached to these parcels. This information on the people to land relationship is crucial in the immediate post disaster situation. Following the relief and early recovery transition period – where focus is on the overriding humanitarian efforts of saving lives and providing immediate relief – the recovery and reconstruction phase will to a large extent relate to re-establishing the situation of legal rights to land and properties and the reconstruction of buildings and infrastructure. Sustainable land administration systems provide the basis for managing these processes.

Finally, the process of having managed an actual natural disaster should lead to a process of improved risk and vulnerability assessment to be incorporated into the overall land use planning. This should be reflected through the development of ongoing risk reduction measures. Increased sustainability should then be achieved through increasing the resilience of local communities towards the goal of future disaster prevention.

Integration of all aspects of the disaster risk management circle (as shown in figure 11 above) into the overall land administration system will enable a holistic approach that should underpin the general awareness of the need for being prepared for natural disasters and also being able to manage actual disaster events.

6.2 Building the capacity for disaster prevention and management

The capacity to be prepared for and manage natural disasters will of course include the use of early warning systems that provide timely and effective information in due time for taking the necessary actions and preparing for an efficient response.

Another key issue is to establish the necessary political commitment for integrating mitigating measures and disaster risk reduction into the general development planning and sectoral policies, and to implement these policies through organisational structures and regulatory frameworks.

Establishing a general public awareness policy in relation to management of natural disasters is essential. This should lead to information programs, education and training and research in disaster risk reduction.

In the context of disaster risk reduction, capacity building can be achieved through disaster management training and education, public information on disasters, the transfer, provision or access to technology or other forms of technical assistance intended to improve institutional efficiency. The concept also relates to the training of disaster managers, the transfer of technical expertise, the dissemination of traditional knowledge, strengthening infrastructure and enhancing organizational abilities (UN/ISDR 2004).

To achieve improvements concerning these goals, the process of capacity development should be addressed at all levels and all sectors. In the 21st century, the key issues in capacity-building efforts are strengthening the legal and organizational capabilities of institutions in charge of disaster risk management and the networking between them. Figure 12 summarizes good governance and capacity building as a central component regarding the process and implementation of disaster risk management and sustainable development.

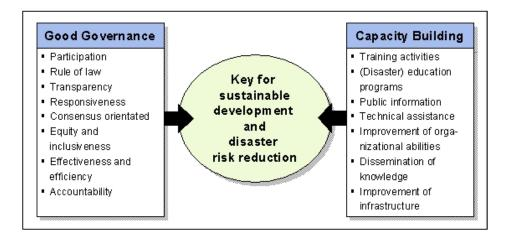


Figure 12. Good governance and capacity building for disaster risk reduction and sustainable development (FIG 2006).

7. FINAL REMARKS

No nation can build land management institutions without thinking about integration of activities, policies, and approaches. Technology opportunities provide additional motivation. Careful management of land related activities on the ground are crucial for delivery of sustainability.

Land administration systems, in principle, reflect the social relationship between people and land recognized by any particular jurisdiction or state. Such a system is not just a GIS. On the other hand, Land Administration Systems are not an end in itself but facilitate the implementation of the land policies within the context of a wider national land management framework.

Land administration activities are not just about technical or administrative processes. The activities are basically political and reflect the accepted social concepts concerning people, rights, and land objects with regard to land tenure, land markets, land taxation, land-use control, land development, and environmental management.

Sustainable land administration systems provide clear identification of the individual land parcels and land rights attached to these parcels. This information on the people to land relationship is crucial and plays a key role in adaptation to climate change and in prevention and management of natural disasters. No matter the inequity between the developed and developing world in terms of emissions and climate consequences, there is a need to develop relevant means and measures for adaptation to climate change both in both the rich and the poorer countries.

Building sustainable and spatially enabled land administration systems will enable control of the access to land as well as the control of the use of land. The systems should identify all prone areas subject to sea-level rise, drought, flooding, fires, and potential natural disasters. The systems should also include relevant measures and regulations to prevent the impact on predicted climate change as well as natural disasters and provide preparedness for managing any disaster events.

The land management perspective and the operational component of integrated and spatially enabled land administration systems therefore need high-level political support and recognition.

In short, the linkage between climate change adaptation and sustainable development should be self evident. Measures for adaptation to climate change and prevention and management of natural disasters must be integrated into strategies for poverty reduction to ensure sustainable development and meeting the Millennium Development Goals.

REFERENCES

Ban Ki-moon (2009): The time to act is now. In urban world, Vol.1, Issue 2, march 2009. Un-Habitat, Nairobi.

Chiu, Amanda (2009): The Changing Climate and a Warming world: http://www.peopleandplanet.net/doc.php?id=754§ion=8

Communities and Local Government (2008): Place matters: the Location Strategy for the United Kingdom. http://www.communities.gov.uk/publications/communities/locationstrategy

Enemark, S. (2004): Building Land Information Policies. Proceedings of Special Forum on Building Land Information Policies in the Americas. Aguascalientes, Mexico, 26-27 October 2004. <u>http://www.fig.net/pub/mexico/papers_eng/ts2_enemark_eng.pdf</u>

Enemark, S. (2006): People, Politics, and Places – responding to the Millennium Development Goals. Proceedings of international conference on Land Policies & legal Empowerment of the Poor. World Bank, Washington, 2-3- November 2006. <u>http://www.fig.net/council/enemark_papers/2006/wb_workshop_enemark_nov_2006_paper_.pdf</u>

Enemark, S. and McLaren, R. (2008): Preventing Informal Development – through Means of Sustainable Land Use Control. Proceedings of FIG Working Week, Stockholm, 14-19 June 2008.

http://www.fig.net/pub/fig2008/papers/ts08a/ts08a_01_enemark_mclaren_2734.pdf

FAO (2007), Good Governance in Land Tenure and Administration, FAO Land Tenure Series no 9. Rome. <u>ftp://ftp.fao.org/docrep/fao/010/a1179e/a1179e00.pdf</u>

FIG (2006): The Contribution of the Surveying Profession to Disaster Risk Management. FIG Publication No. 38. FIG Office, Copenhagen, Denmark. http://www.fig.net/pub/figpub/pub38/figpub38.htm

IPCC (2007): Climate Change 2007. Fourth Assessment Report. Cambridge University Press.

Molen, Paul v. d. (2009): Cadastres and Climate Change. Proceedings of FIG Working Week, Eilat, Israel, 3-8 May 2009. FIG Article of the Month, August2009. http://www.fig.net/pub/monthly_articles/august_2009/august_2009_vandermolen.html

RICS (2009): The Built Environment Professions in Disaster Risk reduction and Response. RICS, London.

http://www.rics.org/NR/rdonlyres/8810B119-367D-46AE-B5A7-A2F099C5BA39/0/BEProfessionsGuide.pdf United Nations (2000): United Nations Millennium Declaration. Millennium Summit, New York, 6-8 September 2000. UN, New York. http://www.un.org/millennium/declaration/ares552e.pdf

UNEP (2009): The Role of Ecosystem management in Climate Change Adaptation and Disaster Risk Reduction. Copenhagen Dicussion Series. <u>http://www.unep.org/climatechange/LinkClick.aspx?fileticket=rPyahT90aL4%3d&tabid=1</u> <u>29&language=en-US</u>

UN-HABITAT (2008a): State of the World's Cities 2008/2009. Harmonious Cities. Overview and Key Findings. Nairobi, Kenya.

UN-Habitat (2008b): Secure Land Rights for all. UN Habitat, Global Land Tools Network. <u>http://www.gltn.net/en/e-library/land-rights-and-records/secure-land-rights-for-all/details.html</u>

UN-ISDR (2004): Living with Risks: A Global Review of Disaster Reduction Initiatives. United Nations publications. http://www.unisdr.org/eng/about_isdr/basic_docs/LwR2004/ch1_Section1.pdf

Williamson, Enemark, Wallace, Rajabifard (2009): Land Administration Systems for Sustainable Development. ESRI Press. In press.

BIOGRAPHICAL NOTES

Stig Enemark is President of the International Federation of Surveyors, FIG 2007-2010. He is Professor in Land Management and Problem Based Learning at Aalborg University, Denmark, where he was Head of School of Surveying and Planning 1991-2005.

He is a well known international expert in the areas of land administration systems, land management and spatial planning, and related educational and capacity building issues. He has published widely in these areas and undertaken consultancies for the World Bank and the European Union especially in Eastern Europe, Sub Saharan Africa.

CONTACTS

Prof. Stig Enemark FIG President Department of Development and Planning, Aalborg University, 11 Fibigerstrede 9220 Aalborg, DENMARK Email: <u>enemark@land.aau.dk</u> Website: <u>www.land.aau.dk/~enemark</u>