#### HIGH LEVEL FORUM ON GLOBAL GEOSPATIAL MANAGEMENT INFORMATION

WORKING PAPER No. 2

First Forum Seoul, Republic of Korea, 24-26 October 2011

Arctic Spatial Data Infrastructure (Arctic SDI) \*

<sup>\*</sup> Submitted by: Mr. Magnús Guðmundsson, Director General, National Land Survey of Iceland



## **Arctic Spatial Data Infrastructure**

(Arctic SDI)

**Pan-Arctic Cooperation among Ten Mapping Agencies** 

www. arctic-sdi.org





### The Arctic

- 1/6 of the earth's landmass
- More than 30 million km<sup>2</sup>
- 24 time zones
- Over hundred languages



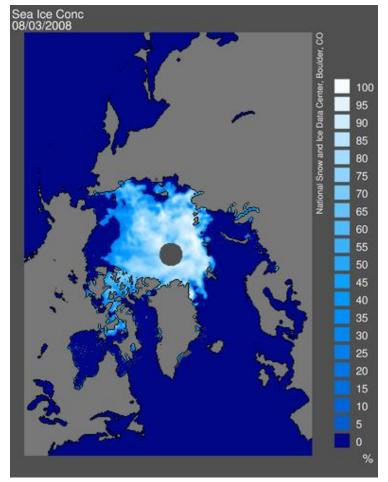




## Monitoring the environment





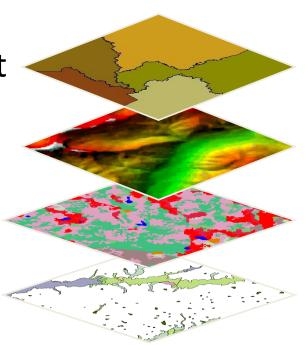






## Why Arctic SDI?

- Wide array of spatial data around the Arctic
- Datasets are distributed throughout many organisations often not integrated or coordinated
- Arctic SDI would allow for more robust management and manipulation of data for both research and management purposes.

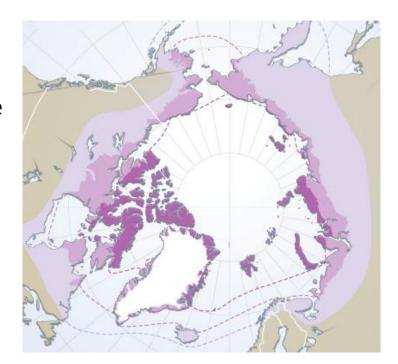




### **Participating Organisations in the Arctic SDI:**



- Norwegian Mapping and Cadastre Authority
- National Land Survey of Iceland
- National Land Survey of Sweden
- Centre for Topographic Information, Canada
- National Survey and Cadastre, Denmark (Faroe Islands)
- The Government of Greenland
- National Land Survey of Finland
- The Federal Service for State Registration, Cadastre and Mapping, Russia
- US Geological Survey, USA
- Conservation of Arctic Flora and Fauna (CAFF) Working Group of the Arctic Council



























## **Arctic SDI support**

- Arctic SDI discussions have been ongoing for a number of years
- The Arctic SDI initiative received, after a request from the Nordic Mapping Agencies, the formal support of the Arctic Council at its Senior Arctic Officials (SAO) meeting in November 2009
- Support of all the eight Arctic Council countries i.e. Canada, Denmark (Faroes, Greenland), Finland, Iceland, Norway, Russian Federation, Sweden and the United States
- The Nordic Council of Ministers and Greenland have provided funding to help insure the successful completion of the project





















#### PROJECT FRAMEWORK

- Project phases -

# **Arctic SDI**

Structuring Phase 2010/2011

Establishing Phase 2011/2012

Operational Phase 2012/2013



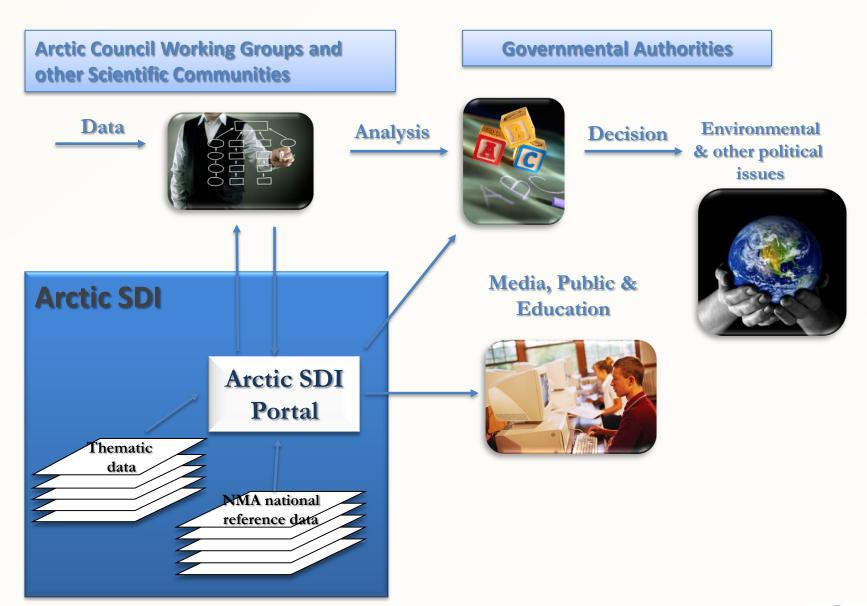


### **Arctic SDI**

#### - Vision -

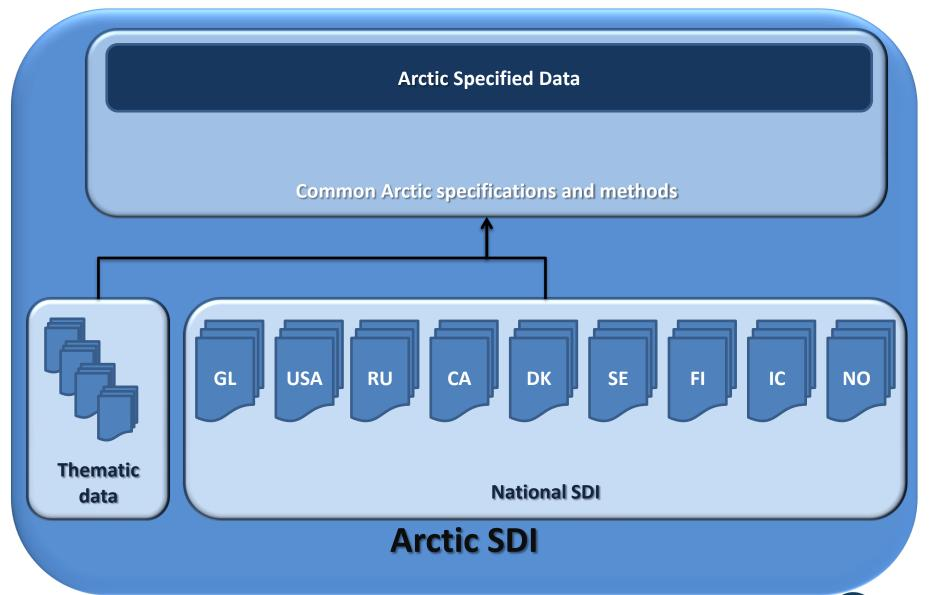
An Arctic SDI – based on sustainable cooperation between mandated national mapping organisations – which will provide for access to spatially related reliable information over the Arctic to facilitate monitoring and decision making





#### **Arctic SDI draft Arcitecture**







#### **Arctic SDI**

### **Expected results**

- Access to relevant and updated geographical reference data and thematic information covering the entire circumpolar region
- Daily use of the project's web map services in schools and universities in the Arctic and elsewhere
- Possibilities for media to receive relevant and updated information
- Possibilities to foster cooperation with industry on Arctic issues





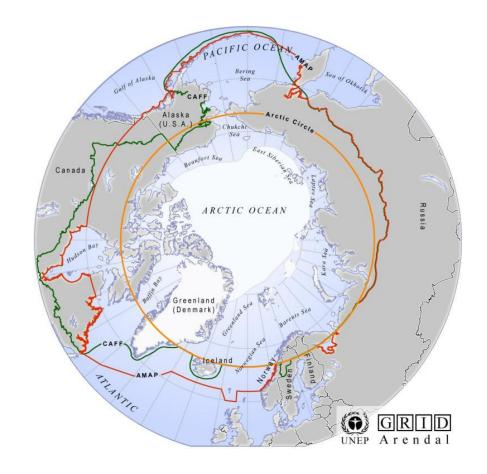
#### Area and reference map scale

The Arctic SDI will cover the Arctic regions of the involved participating countries, as defined by the countries themselves.

#### Scale

It is envisioned that the Arctic SDI will be in the range of 1: 200 000

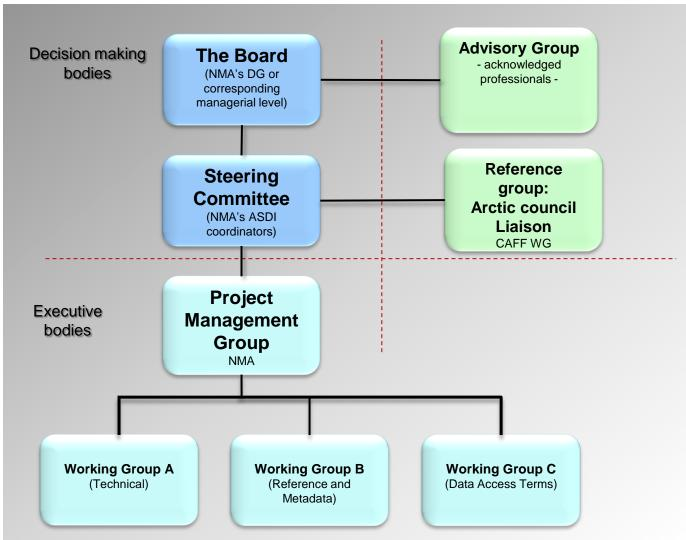
**-1:1 000 000** 







#### **Project Organisation**



#### **Status of Arctic SDI project**



- Project Management Group is taking care of daily work (1,5 man year, Norway and Sweden)
- The Steering Committee is up and running, meeting in Reykjavík in April 2011 and Moscow in September 2011
- The Project plan and Project Organisation were approved in April 2011
- Two Working groups were started in September 2011
- Advisory Group is active
- Establishment of the MoUs between the National Mapping Agencies in is in process
- The Board of the Project will meet soon (Directors Generals)
- Support from European Environmental Agency and EuroGeographics

























