HIGH-LEVEL GROUP ON THE

INTEGRATED GEOSPATIAL INFORMATION FRAMEWORK (HLG-IGIF)

Third meeting (virtual)

Thursday, 29 July 2021, 10:00 hrs. – 12:00 hrs. (UTC) / 06:00 a.m. – 8:00 a.m. (EDT/UTC-4)

Provisional Agenda:

- 1. Welcome and Introductions
- 2. Adoption of Agenda and Organization of the Meeting
- 3. Consideration and adoption of the HLG-IGIF Strategic Plan
- 4. Review of the results from questionnaire
- 5. Consideration of priorities of the HLG-IGIF
- 6. Developing a High-Level Plan of Work
- 7. Implementing the schedule of work for the HLG-IGIF (over the next 12 months)
- 8. Eleventh session of UN-GGIM report and side event
- 9. Any other matters



United Nations Committee of Experts on Global Geospatial Information Manageme

HIGH-LEVEL GROUP ON THE HTEGRATED GEOSPATIAL INFORMATION FRAMEWORK Positioning geospatial information to address global challenge .

1

AGENDA ITEM #1 Welcome and Introductions

"The High-Level Group of the Integrated Geospatial Information Framework (HLG-IGIF) aims to: provide the strategic leadership, promotion, coordination, planning and oversight to successfully sustain the uptake and implementation of the IGIF; explicitly demonstrate the societal value and impact of the IGIF, and associated progress towards enabling the achievement of the SDGs; provide expertise and advice to assist countries in their implementation of the IGIF at the country level; and mobilize needed resources for implementation and to maintain the momentum and evolving refinement of the IGIF with Member States and other key stakeholders."

https://ggim.un.org/documents/HLG-IGIF_ToR_February%202021.pdf



United Nations Committee of Experts on

TIGH-LEVEL GROUP ON THE NTEGRATED GEOSPATIAL INFORMATION FRAMEWORK agim un ora

ggim.un.org

AGENDA ITEM #1 Welcome and Introductions

Membership

JN-GGIM

UN-GGIIVI Bureau	
Belgium	Ms. Ingrid Vanden Berghe
Tonga	Ms. Rosamond Bing
Cameroon	Mr. Fernand Isseri

UN-GGIM: Africa UN-GGIM-AP

Burkina Faso Mr. Halidou Nagabila Indonesia Mr. Antonius B Wijanarto Ethiopia Mr. Tulu Besha Bedada Mr. Bakytbek Djusupbekov Kyrgyzstan Morocco Mr. Kamal Outghouliast Mongolia Mr. Tsevelsodnom Gankhuu Ms. Maroale Mimi Chauke South Africa Nepal Mr. Prakash Joshi

UN-GGIM: Americas UN-GGIM: Europe

Mr. Cristián Araneda Hernández Germany Mr. Pier-Giorgio Zaccheddu Chile Jamaica Ms. Simone Lloyd Netherlands Mr Frank Tierolff Panama Ms. Isis Tejada Sweden Mr. Anders Sandin United States Ms. Deirdre Bishop **United Kingdom** Mr. Jamie Clark

UN-GGIM: Arab States
Algeria Mr. Hamid Oukaci

Jordan Mr. Mu'ammar Kamel Haddadin

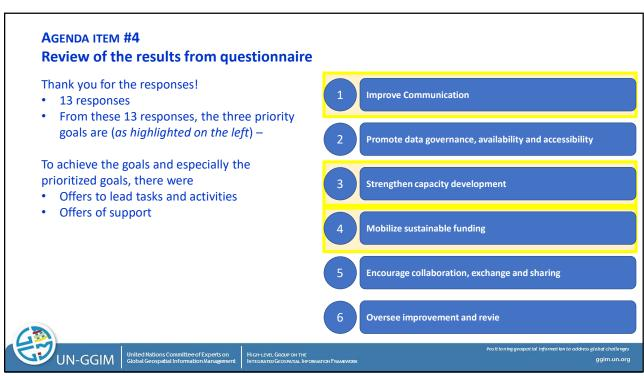
http://ggim.un.org/UNGGIM-HLG-IGIF/

oning geospatia: Information to address global challenge anim.un. or

,

AGENDA ITEM #2 **Adoption of Agenda and Organization of the Meeting** 1) Welcome and Introductions (Co-Chair) 00:05 2) Adoption of Agenda and Organization of the Meeting (Co-Chair) 3) Consideration and adoption of the HLG-IGIF Strategic Plan (Co-Chair) 00:10 00:25 4) Review of the results from questionnaire (Co-Chair) 5) Consideration of priorities of the HLG-IGIF (Co-Chair) 00:30 6) Developing a High-Level Plan of Work (Co-Chair) 00:50 7) Implementing the schedule of work for the HLG-IGIF (over the next 12 months) (Co-Chair) 01:30 8) Eleventh session of UN-GGIM (Co-Chair/Secretariat) 01:45 a) Report b) Side Event 01:55 9) Any other matters (Co-Chair) a) Meeting summary and outcomes **Next Meeting UN-GGIM**





AGENDA ITEM #5 Consideration of priorities of the HLG-IGIF

What are the priorities of the HLG-IGIF to deliver its Strategic Plan and ensure the sustained success of the IGIF?

The three priorities as identified by 13 members of the HLG-IGIF -


- 1 Improve Communication
- 3 Strengthen capacity development
- 4 Mobilize sustainable funding



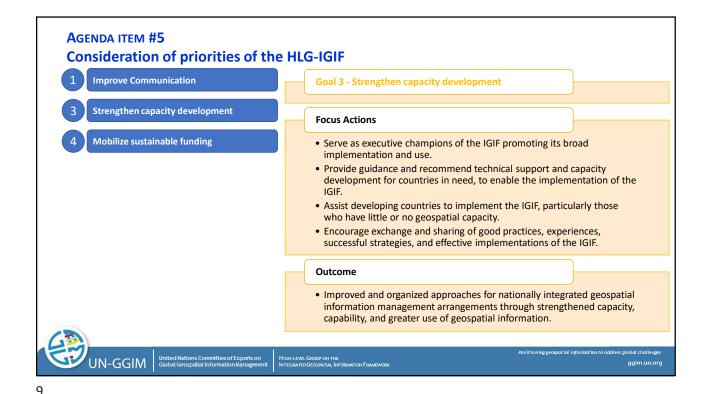
United Nations Committee of Experts on Global Geospatial Information Manageme

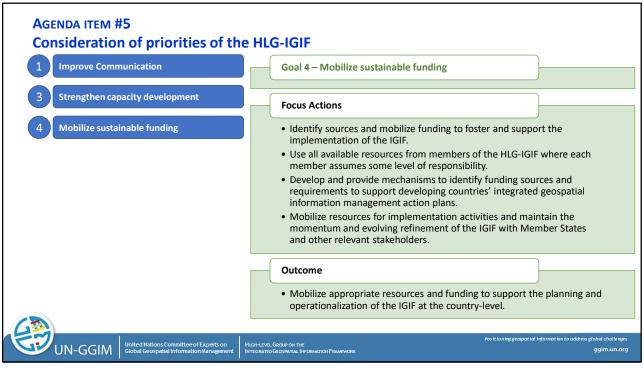
GH-LEVEL GROUP ON THE TEGRATED GEOSPATIAL INFORMATION FRAMEWOR ositioning geospatial information to address global challenges .

7



Q





AGENDA ITEM #6 Develop a high-level Plan of Work Plan of Worl Deliverable(s) -Responsible HLG Strategic Objective Resources Required Current Status -Member Completion Date <objective <name> <resources> <status> <priority> a) Develop a communication strategy Develop a communication and engagement plan of Identify appropriate communication channels including social media Share and exchange good practices, outcomes and realized benefits a) Identify funding sources and their funding modality Develop guideline to estimate investment/budget to implement IGIF at the country-level (share lessons **Cross-cutting** Members work with their governments to promote the value and utility of geospatial information to the wider community including at the General Assembly **UN-GGIM**

11

AGENDA ITEM #7 Implementing the schedule of work for the HLG-IGIF

Apart from the prioritized goals, the tasks and activities discussed earlier, the report to the eleventh session also identified some key issues including:

As a living document, that is 'country owned and country led', there is still more that needs to
be done to refine and improve the Implementation Guide as an evolving process. However, it
represents an enormous task, which is presently under-resourced hence schedule of work must
include the finalization and publication of the IGIF Implementation Guide

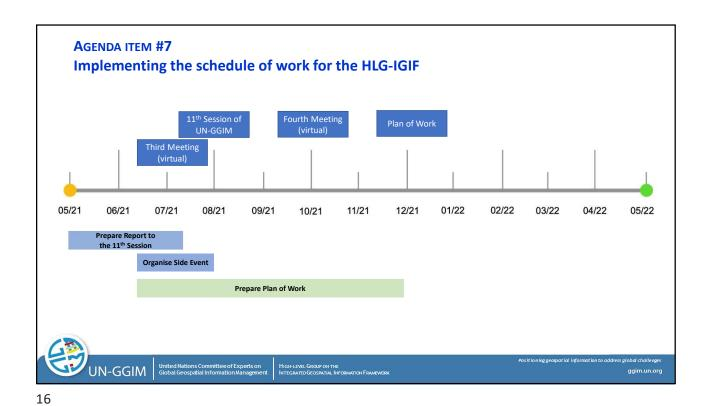


United Nations Committee of Experts on

HIGH-LEVEL GROUP ON THE INTEGRATED GEOSPATIAL INFORMATION FRAMEWORK

agim.un.org

15



AGENDA ITEM #8 Eleventh Session of the United Nations Committee of Experts on Global Geospatial Information Management (UN-GGIM) **Eleventh session of UN-GGIM** 23, 24 and 27 August 2021 Dates of the eleventh session of the Committee of Experts on Global Geospatial **Information Management** Agenda item #1

Election of Officers The Economic and Social Council, in its Agenda item #2 deption of the agenda and other organizational matters

O EIC 20/2021/1 - Provisional Agenda (Arabic Chinese English French Russian

O EIC 20/2021/2 - Organization of Work (Arabic Chinese English French Russian) Decision 2021/233, decided to reschedule the holding of the eleventh session of the ►/C.20/2021/3 - Rules of Procedure Arabic Chinese English Fr
 ►/C.20/2021/CRP.1 - Revised Organization of Work Committee of Experts on Global Geospatial DE/C.20/2021/CRP.2 - Entities invited to participate in the session as observers Information Management, which shall be held in a scaled-down format using a virtual ■ E/C.20/2021/4 - Strengthening geospatial information manage O E/C 20/2021/4 - Summary Arabic Chinese English French Russian Spanis remote simultaneous interpretation Agenda item #4 platform, on 23, 24 and 27 August 2021, © E/C.20/2021/5 - Summary Arabic Chinese English French Russian Spanish and that decisions of the Committee shall ► E/C 20/2021/6 - Integrated Geospatial Information Framework

► E/C 20/2021/6 - Summary Arabic Chinese English French Russian Spanish be adopted through a silence procedure. E/C 20/2021/7 - Global geodetic reference frame

◆ E/C 20/2021/7 - Summary Arabic Chinese English French Russian Spanis Positioning geospatial information to address global challenges HIGH-LEVEL GROUP ON THE United Nations Committee of Experts on UN-GGIM

AGENDA ITEM #8 Eleventh session of UN-GGIM

E/C.20/2021/6/Add.1

Economic and Social Council

27 July 2021

Committee of Experts on Global Geospatial Information Management Eleventh session New York, 23, 24 and 27 August 2021 Item 5 of the provisional agendary Integrated Geospatial Information framework

Integrated Geospatial Information Framework

Note by the Secretariat

Summary

The present paper contains the report of the High-level Group of the Integrated Geospatial Information Framework, prepared with the assistance of the Secretariat, on the Integrated Geospatial Information Framework for consideration by the Committee of Experts on Global Geospatial Information Management.

At its tenth session, held virtually on 26 and 27 August and 4 September 2020, the Committee of Experts adopted decision 10/103, in which it welcomed the efforts to further develop and refine the Implementation Guide of the Integrated Geospatial Information Framework as a means of strengthening national geospatial information management arrangements within and across Member States. The Committee adopted the Implementation Guide of the Framework, subject to further refinement and finalization, as a means of strengthening national geospatial information management arrangements within and across Member States at the institutional level and supporting the implementation of the Sustainable Development Goals, especially in developing countries. The Committee noted the global significance of the Framework, which served as a key umbrella for the many activities under the purview of the Committee of Experts, its regional committees and thematic groups, and which could be applied to any country to guide transformative change. The Committee recognized that both developed and developing countries were currently implementing the Framework and developing country-level action plans on an optional and voluntary basis, in accordance with the available guidance and tools.



United Nations Committee of Experts on Global Geospatial Information Management

HIGH-I

18

AGENDA ITEM #8 Eleventh session of UN-GGIM

E/C.20/2021/6/Add.1

VIII. Points for discussion

- 57. The Committee of Experts is invited to:
 - (a) Take note of the present report, express its views and provide guidance and support on the activities and progress of the HLG-IGIF;
 - (b) Consider the "Strategic Plan" with a view towards its adoption, and provide guidance on the goals and priorities recommended by the HLG-IGIF;
 - (c) Take note of the priority goals of the Strategic Plan and provide suggestions and consider offers of resources to achieve the actions for improving communication, strengthening capacity development, and/or mobilizing sustainable funding:
 - (d) Take note of the importance and urgency to finalize the Implementation Guide, to revise the Overarching Strategic Framework, and to digitally published the IGIF, and in this regard, express views and guidance on finalizing and publishing the IGIF:
 - (e) Consider, provide further guidance and offer resources to adequately sustain the IGIF as a living document and continuously evolving resource for Member States:
 - (f) Urge the implementation of the IGIF at the country-level by leveraging the IGIF Implementation Guide, employing the 'self-paced, learn and discover' approach and use of its guides and resource materials to assess, design and develop country-level Action Plan within a sub-regional collective modality;
 - (g) Provide any further guidance regarding the way forward to sustain the IGIF as a forward-looking framework with its interlinkages and to encourage Member States to adopt the IGIF and its resources to create, enhance, or bolster their integrated geospatial information management capabilities in response to increasingly challenging national, regional, and global demands.



AGENDA ITEM #8

Eleventh session of UN-GGIM

Proposed objective of a side event organized by the HLG-IGIF

- To create awareness of the HLG-IGIF established by UN-GGIM to provide strategic leadership, coordination and oversight in order to ensure the sustained success of the IGIF;
- To inform and engage delegates and observers to the eleventh session on the strategic goals, activities and progress of the HLG-IGIF

Initial outline for the side event -

- Opening < 5 min
 - Rationale for the establishment of the HLG-IGIF with executive-level membership
 - Terms of Reference and composition
- Strategic Plan < 10 min
 - Mandate, Objective, Purpose
- Strategic Goals, focus actions and desired outcomes < 25 min
- Plan of Action and Schedule of Work <10 min
- Moderated and open discussion <25 min



United Nations Committee of Experts on Global Geospatial Information Managemen HIGH-LEVEL GROUP ON THE

Positioning geospatial information to address global challenge

ggim.un.org

20

