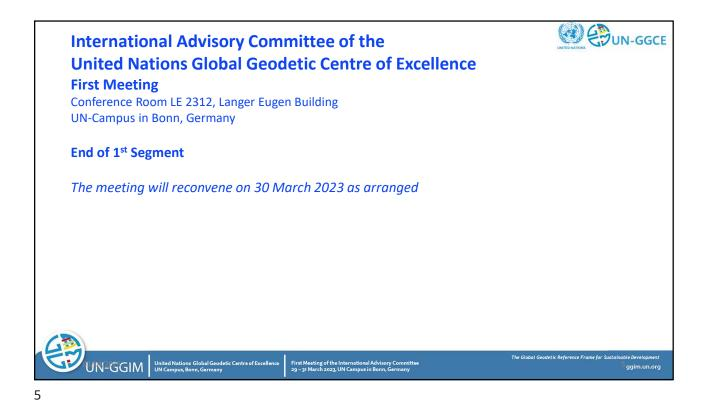


```
1
```




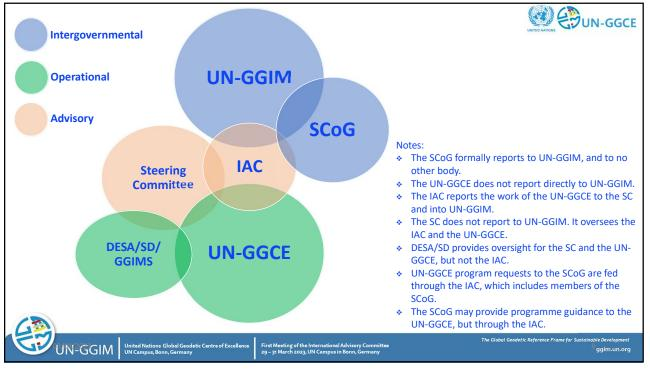


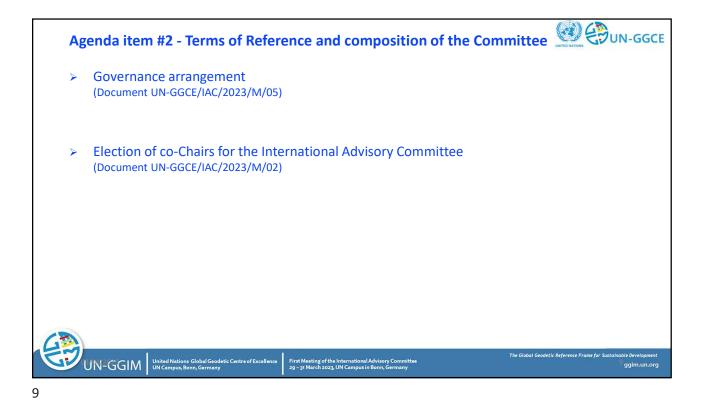







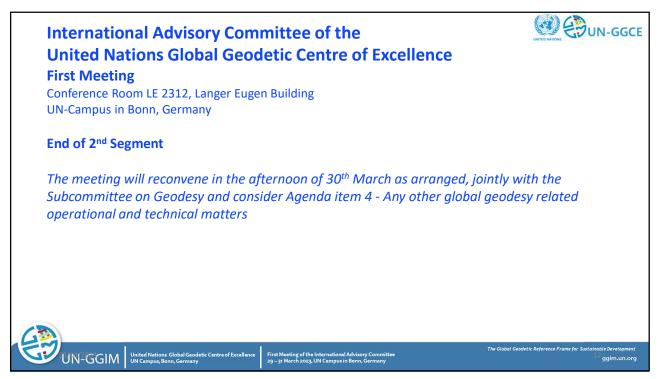


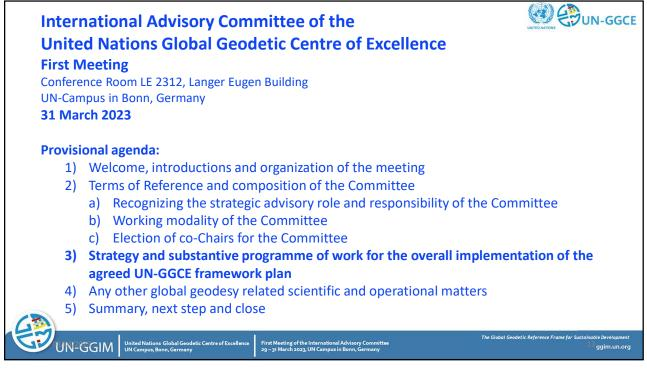




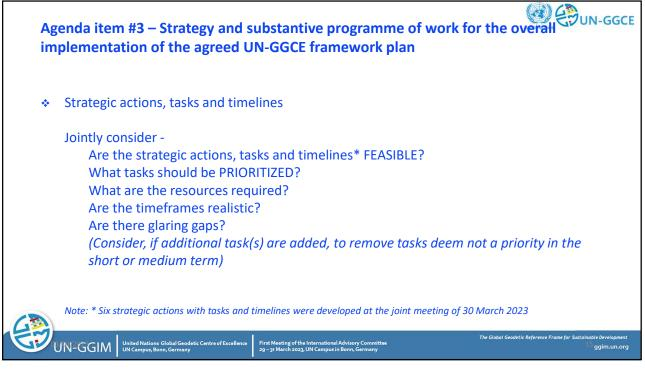


Agenda item #3 - Project plan and annual budget       Image: Comparison of the second se	
<b>Project Plan - Outline</b> The strategic priority of UN-GGCE is to implement resolution A/RES/69/266 by enhancing coordination and coherence in global geodesy development leveraging the UN-IGIF to facilitate enhanced coordination and coherence across Member States and international geodetic organizations towards an accurate, accessible and sustainable GGRF for the betterment of society, environment and economy.	
Vision:	Enhanced multi-lateral collaboration for an accurate, accessible and sustainable Global Geodetic Reference Frame to support good policy development and decision-making for inclusive social progress, increasing environmental sustainability and vibrant economic development
Objective:	Strengthening and advancing global geodetic cooperation and coordination, worldwide geodetic infrastructure, standards and policies, education, training and capacity development, and communication and awareness, to maximize the benefit from ongoing geodetic efforts, ensure coherence and avoid duplication
Strategic Actions:	<ul> <li>Preparation and implementation of a global geodesy development plan</li> <li>Developing and implementing a modality to advance global geodesy coordination and coherence</li> <li>Improving national contributions to global geodesy</li> </ul>
Outputs:	Include: development of norms, modalities and guides; engagement and consultations; expert meetings and training workshops; consultancies, studies and publications
United Nations Global Geodetic Centre of Excellence         First Meeting of the International Advisory Committee         The Global Geodetic Reference Frame for Sustainable Development.           UN-GGIM         United Nations Global Geodetic Centre of Excellence         First Meeting of the International Advisory Committee         The Global Geodetic Reference Frame for Sustainable Development.	










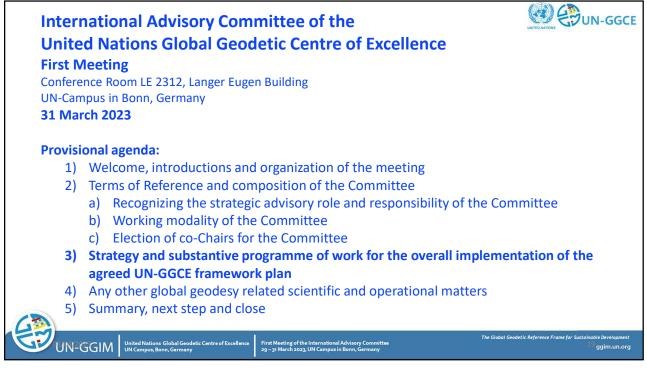







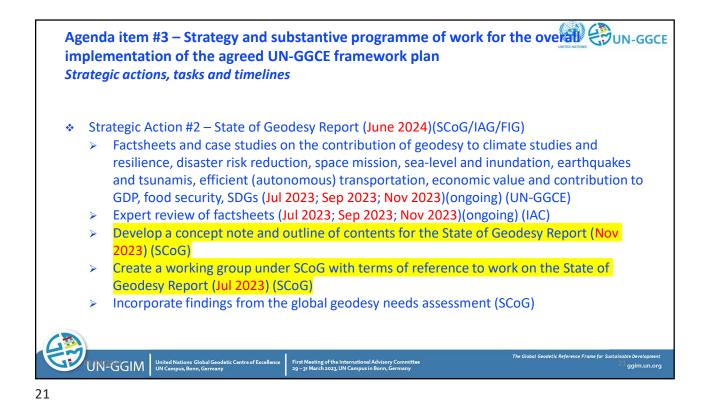








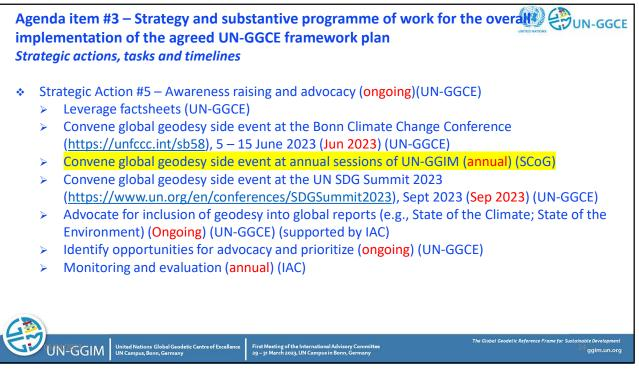




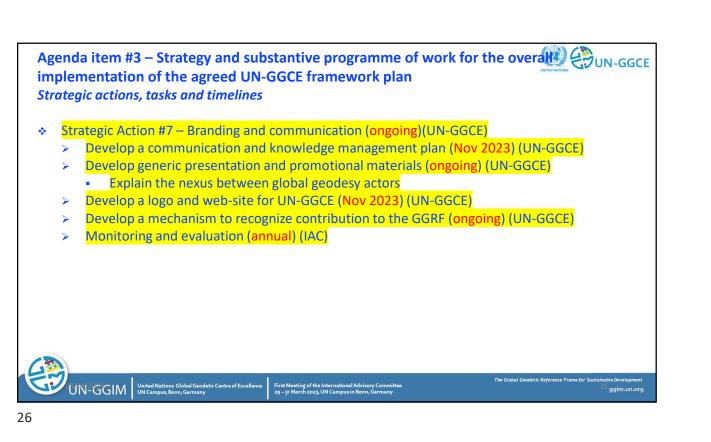


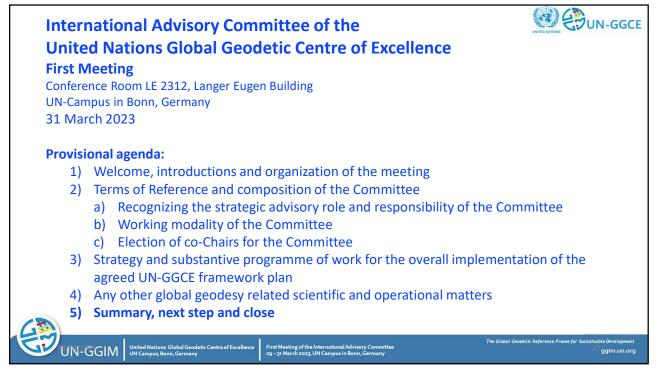















International Advisory Committee of the United Nations Global Geodetic Centre of Excellence First Meeting 29 – 31 March 2023



First Meeting of the International Advisory Committee 29 – 31 March 2023, UN Campus in Bonn, Germany



Experts on Global Geospatial Information Management

**2 – 4 August 2023** UNHQ, New York

The Global Geodetic Reference Frame for Sustainable Developm

30

UN-GGIM United Nations Global Geodetic Centre of Excelle UN Campus, Bonn, Germany