Expert Group on Land Administration and Management

New York - August 5, 2019

Co-chairs:

Kees de Zeeuw - The Netherlands Silvano Tjong-Ahin, Surinam





United Nations Committee of Experts on Global Geospatial Information Management

Expert Group on Land Administration and Management Positioning geospatial information to address global challenges



Expert group on Land Administration and Management (UN-EG-LAM)

- Play a leading role at the policy level by **raising political awareness** and highlighting the importance to decision makers of the need for timely and fit for purpose land administration and management and;
- Encourage the use of geospatial information tools and systems to improve the legal certainty of all citizens in the world with respect to the registration of the relation between people and land.



IN-GGIM

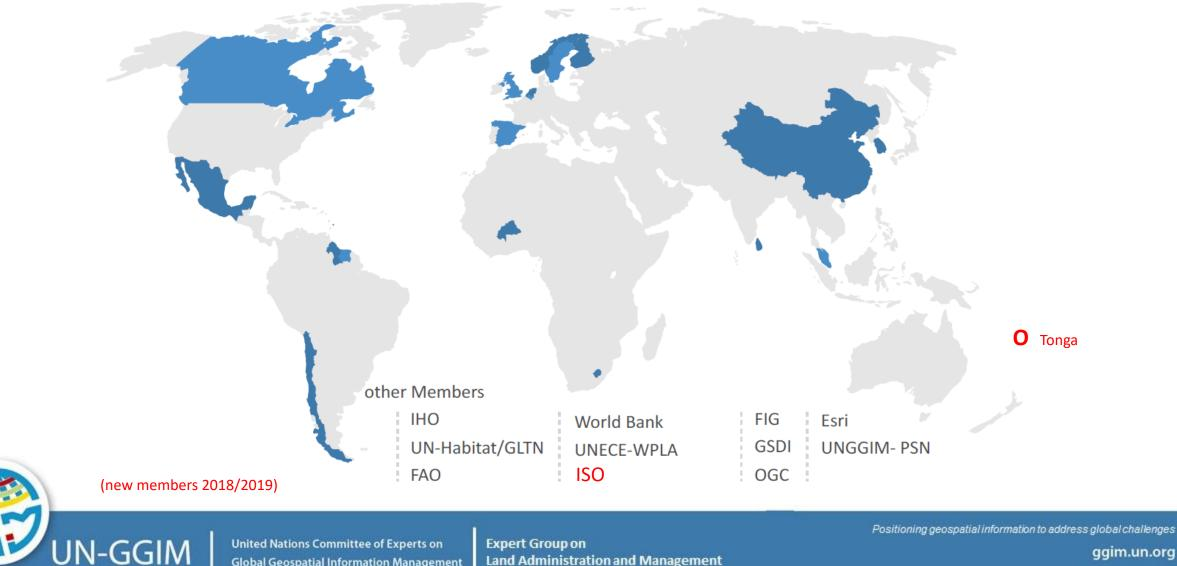






United Nations Committee of Experts on Global Geospatial Information Management Expert Group on Land Administration and Management

21 Member states, 11 professional organisations



Land Administration and Management

Global Geospatial Information Management

Agenda

Moderator: Mr. Kees de Zeeuw

Co-Chair Expert Group on Land Administration and Management/Cadastre and Land Registry Agency and Mapping Agency, The Netherlands

Opening Statement

• Ms. Dorine Burmanje, Co-Chair, UN-GGIM/Cadastre and Land Registry Agency and Mapping Agency, The Netherlands

Framework for Effective Land Administration – An introduction

 Ms. Eva-Maria Unger, Cadastre and Land Registry Agency and Mapping Agency, The Netherlands

Governance, Institutions and Accountability and Legal and Policy

• Mr. Joep Crompvoets, University Leuven, Belgium

Financial and Data

- Ms. Kathrine Kelm, World Bank (to be presented by Kees de Zeeuw) Innovation and Standards
- Mr. Brent Jones, Esri

Partnerships, Capacity and Education & Advocacy and Awareness

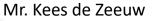
• Mr. Durwin Humphrey, Guyana Lands and Survey Commission

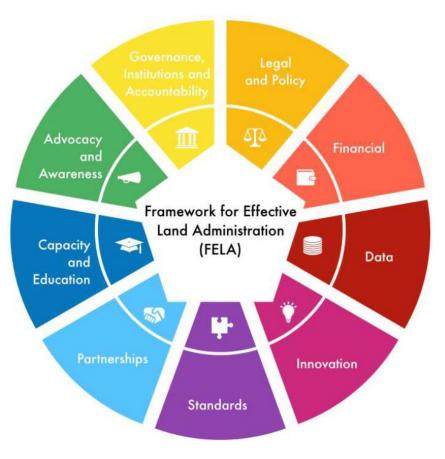
The need and use of the Framework fro the perspective of the Private Sector Network

• Mr. Dieter Fritsch, Hexagon, Rep UN-GGIM PSN and Chair PSN WG LAM

Moderated discussion Wrap Up and close

N-GGIM





Positioning geospatial information to address global challenges

Expert Group on Land Administration and Management