UN-GGIM Academic Network Side Event: The SDGs Connectivity Dilemma: Urban Settlements, Resilience, and Sustainability

Talking points for the Session
"Requirements and enabling tools for implementing the SDGs in urban settings"

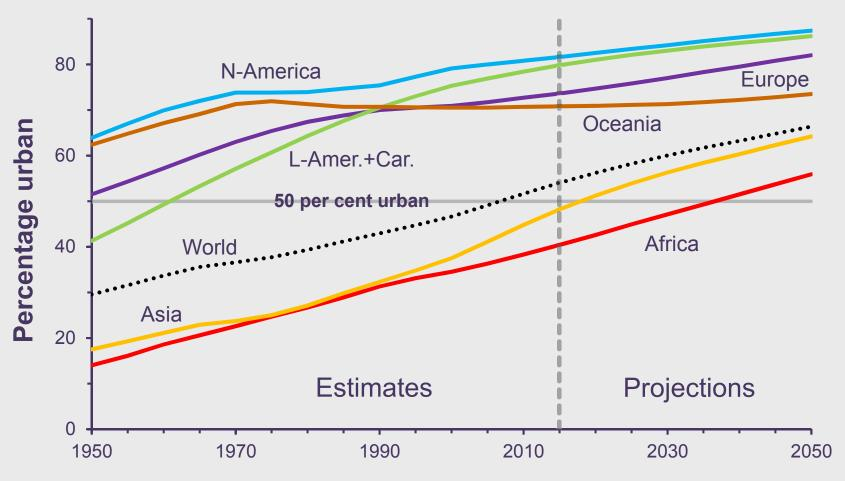
Frank Swiaczny, Population Division, DESA, United Nations New York, 30 July 2018







Urban population



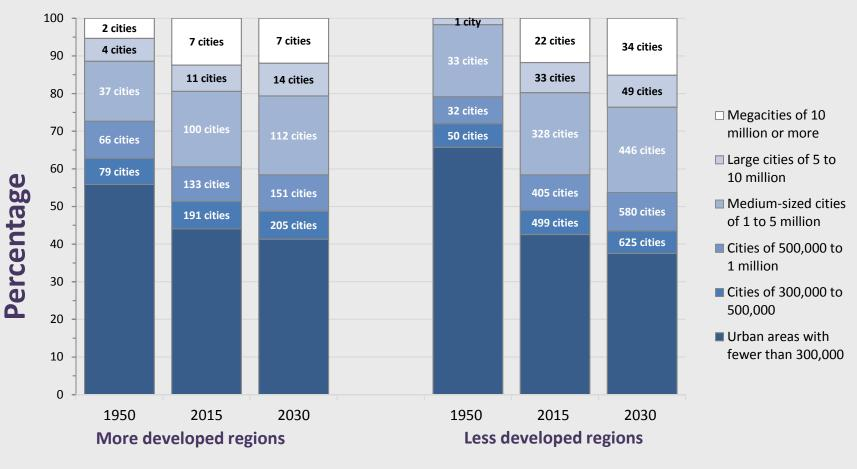
Source: World Urbanization Prospects: The 2018 Revision







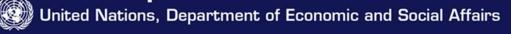
City population by city size class



Source: World Urbanization Prospects: The 2018 Revision



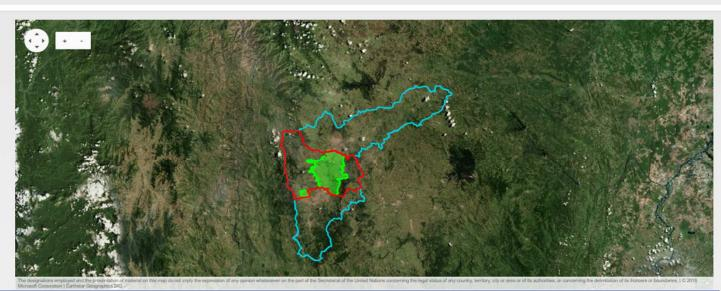






City boundaries database






Drag a column header and drop it here to group by that column											
Ref Date 😨	☐ Official Area Name	Geo Description	∓ Total Population ∓ U	ban Population \mp F	Population 😾 Rural Population 😾		Density = (persons per km²)	Boundary Appearance		Boundary Source	₹
2005-12-16	Área Metropolitana de Medellín (Valle de Aburrá)	Área Metropolitana	3,316,358	3,136,647	179,711	1,158.4	2,862.8	● 2005 MA1	(D) TO FRONT	Departamento Administrativo Naciona Estudistici: www.dame.gav.co (DAM) From manicipio boundaries from Program manicipio boundaries from http://geoportal.dame.gav.co/x2/ page-elementoDexargafotM accordicate the definitions of metro areas in http://www.dam.gav.co/sic/elementoOexargafotM.creanaCO Accessed: 1 December 2016 1 License. https://geoportal.dame.gav.com/metadar https://geoportal.dame.gav.com/metadar	\ Area ated ling to 05/r
2005-12-16	MEDELLÍN	Cabecera Municipal	2,183,557	2,183,557	0	112.5	19,405.3	● 2005 UA1	① TO FRONT	Departamento Administrativo Naciona Estadistica: www.dane.gov.co (DANE) Cabecera municipal boundaries are fro the centro poblado files at http://geoportal.dane.gov.ca/v2/? page=elementoDescargaMGN \ Accessor December 2016 \ License https://geoportal.dane.gov.co/metadat	om used: 1
2005-12-16	Medellín	Municipio	2,219,861	2,183,557	36,304	371.8	5,971.0	● 2005 CP1	• · · · · · · · · · · · · · · · · · · ·	Departamento Administrativo Nacione Estadistrica: www.dane.gov.co (DANE) \ Municipio boundaries are from http://geoportal.dane.gov.co/v2/? page = dementoDescrigaMGN \ Access December 2016 \ License: https://geoportal.dane.gov.co/metadat	Sed: 1



Population Division





THANK YOU





