GeoSpatial Data Science for Urban Resilience: Challenges and Opportunities

Monica Wachowicz

People in Motion Lab University of New Brunswick



8th Session of the Committee of Experts on UN-GGIM Academic Network Forum New York USA 2018

Our Vision

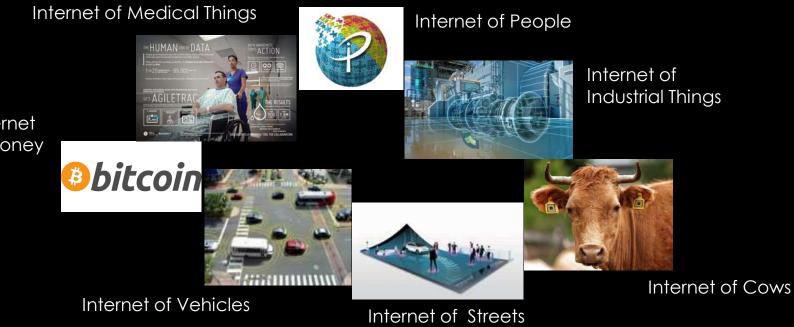
Sensing our cities in real-time will blend our problems.



Internet of Things

Two ways of looking at it:

- 31 billion worldwide physical devices that will be connected and able to exchange data by 2020.
- Intelligent interactivity between humans and things to exchange information & knowledge for fairness and equity.



Internet of Money

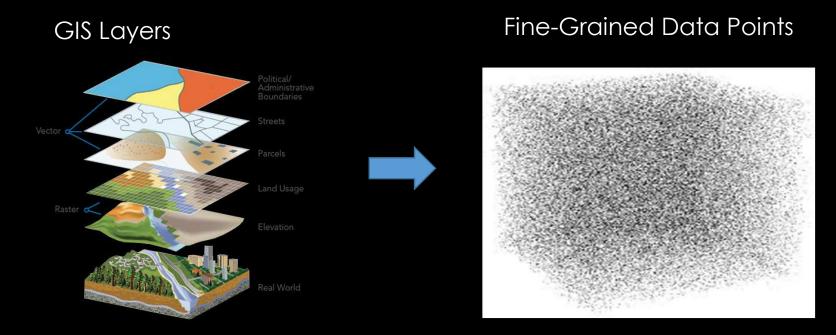
GeoSpatial Data Science

Two ways of looking at it:

- It is now a very multidisciplinary endeavor, drawing on enhanced technologies, ubiquitous communications, and machine learning for learning from IoT data.
- It is about building analytical processes that will transform the relations between government, civil society and private sectors.

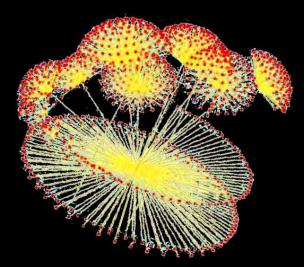


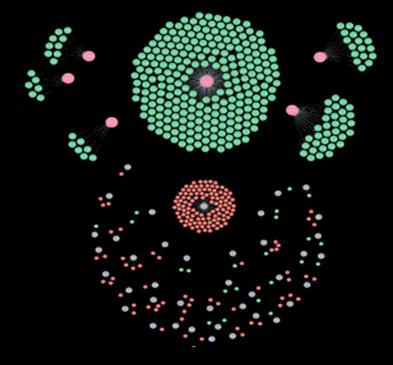
Challenges from an IoT data perspective



- From very low data rate to high data rate
- From fixed things to a need to support mobility

Biological Network Protein-Protein Connectivity CoNe Lab University of Michigan Transit Network Trip-Trip Connectivity People In Motion Lab University of New Brunswick





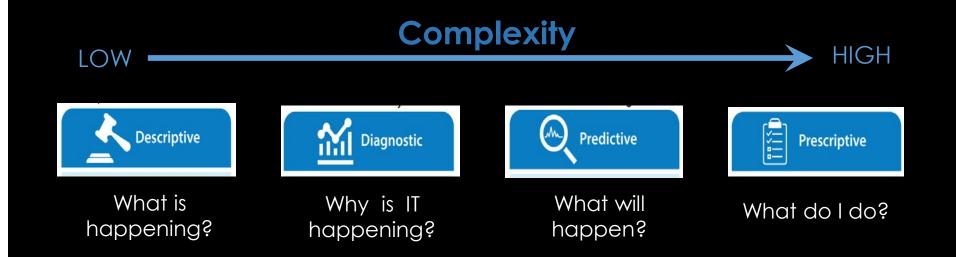
The Path Forward

Design innovative and social responsible IoT technologies for a world in which 'automation' will be embedded in virtually everything around us.

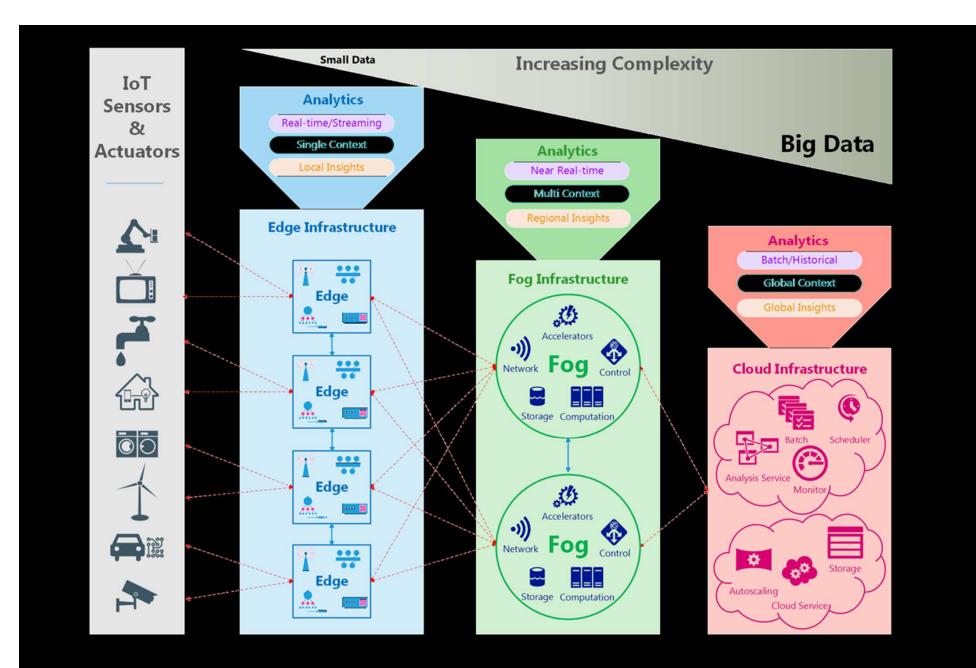
OPPORTUNITIES

Residents Demand Community Management

Challenges from a Data Science perspective



- Analytics Everywhere: from IoT device to the cloud
- Algorithmic Transparency: inspire trust and confidence



Cao and Wachowicz (2018)

The Path Forward

Render analytical processes accountable for their operations for a world in which 'intelligence' will be embedded in virtually everything around us.

OPPORTUNITIES

Urban Governance Urban Systems Urban Security



