# Future We Want on Geospatial Information & Services for Disasters

Dr. Li Pengde National Administration of Surveying, Mapping and Geo-information

> New York 2016-08-01

## **Review on Previous Work**

#### Chengdu Forum on UN-GGIM in 2013



Consider establishing a Working Group to enhance the capacity of countries in disaster preparedness, mitigation, response and recovery taking full advantage of geospatial technologies and expertise.


 A recognition that geospatial information has a vital role to play in all phases of hazard and disaster risk management and reduction
 Agreement on urban hazard and disaster mapping as a key input into the development of a roadmap for a Global Map for Sustainable Development (GM4SD) by UN-GGIM.



## **Laws on Emergency**



## 中华人民共和国 突发事件应对法



第 556 号

《基础测绘条例》已经2009年5月6日国务院第62次常务会议通过,现予公布,自 2009年8月1日起施行。

> 总理 温家宝 二〇〇九年五月十二日

#### **Emergency Response Law**

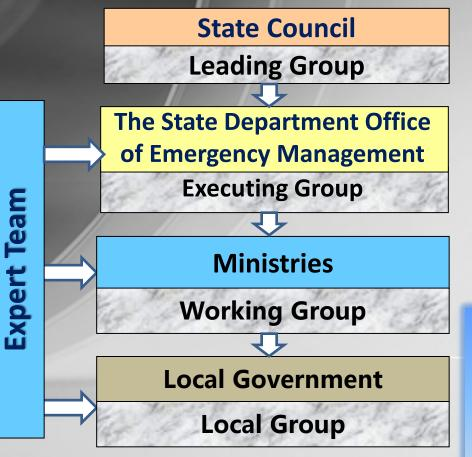
Date issued: 08-30-2007 Effective date: 11-01-2007 Issuing authority: Standing Committee of the National People's Congress Area of law: Civil Affairs, National Security Document Number: Order of the President of the People's Republic of China (No. 69) Regulation of Basic Surveying

#### (State Council Order 556)

Mapping agencies shall

- Carry out emergency mapping tasks,
- Equip with relevant devices and apparatus,
- Organize training and practice,
- Improve emergency mapping capability continuously

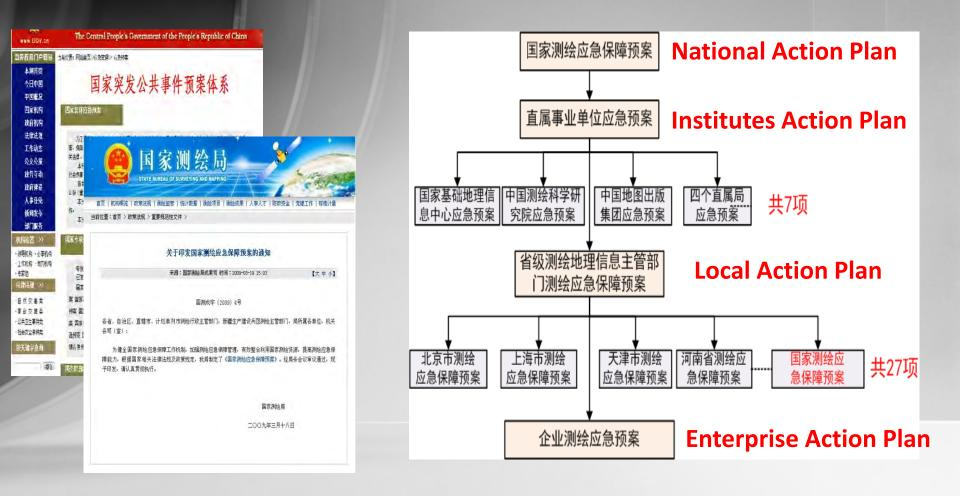
## **National Emergency Commanding System**





NASG, responsible for public and emergency service of surveying and mapping, has built the mechanism for emergency mapping

## **National Emergency Mapping Action Plan**

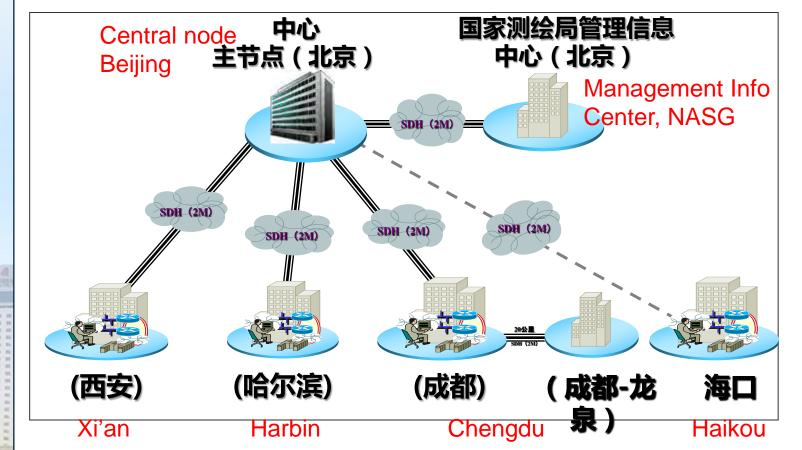


#### Mechanism + Capability + Preparing $- \rightarrow$ Quick Service The State Council issued the National System of Emergency Action Plan,2006.

#### National Emergency Mapping Action Plan of NASG, Issued on Mar. 18, 2009

#### **Infrastructure for Emergency Mapping: Network**

#### Fast and safety network for emergency data transfer



#### **Infrastructure for Emergency Mapping: Instruments**




□UAV □Cameras

Integrated Mobile Mapping system
RS Data Processing System

Fast Mapping and Plotting Machine: Responding time 10 to 20 Minutes

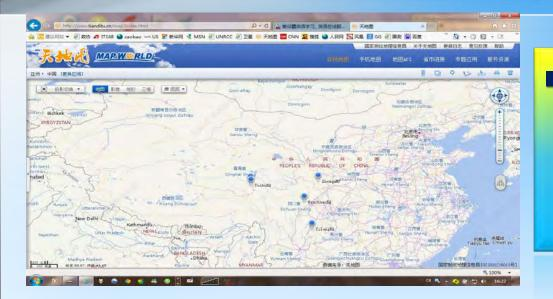
An Integrated Emergency Mapping System



### **Emergency Data Resources**



#### **National Emergency Platform**



MapWorld, supervised by NASG supports various emergency data visualization for authoritative, reliable and unique service.





China has established national emergency platform including 8 rescuing bases and 19 aerial emergency transportation service bases.

#### **A New Project on Emergency**



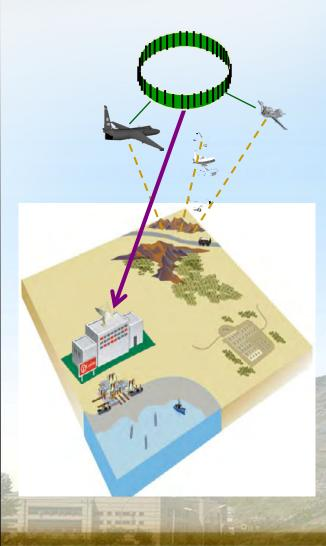
#### **Realize the goal in the future**

- Brings all stakeholders and partners together in Disaster Risk Reduction and Management (DRRM);
- Raise the awareness of the governments on the importance of geospatial information in disaster preparedness, mitigation, response and recovery, sustainable development and safeguarding life.

Common Standards, Protocols and Processes;

Common Infrastructures and Services;

#### **Achievement in Emergency Mapping**



Emergency Mapping System
Quick response mechanism
Commanding GIS platforms
Emergency mapping brigades
Increased Capability

Performed well in mega incidents

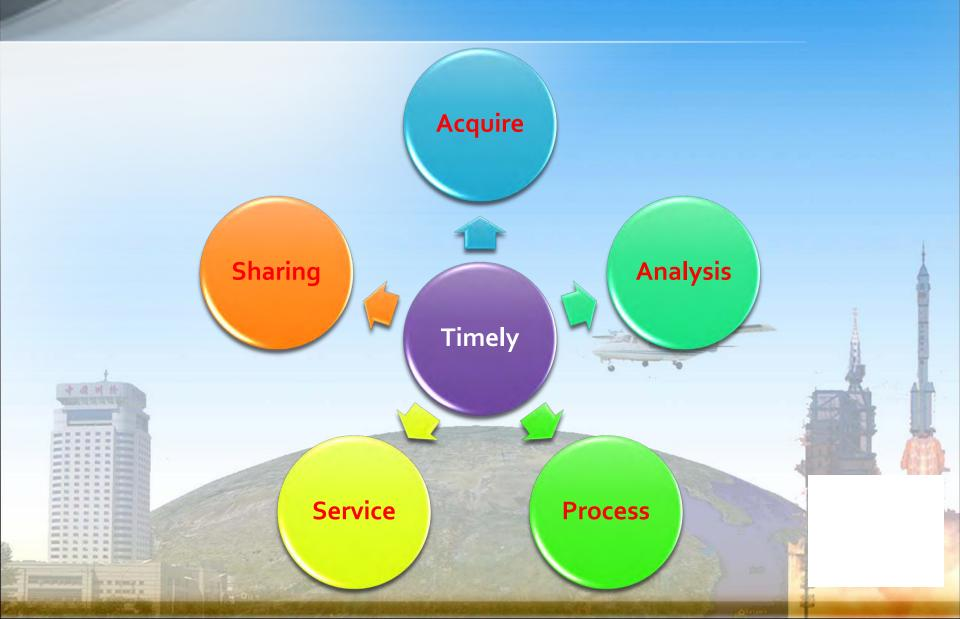


## **Emergency Mapping Capability**



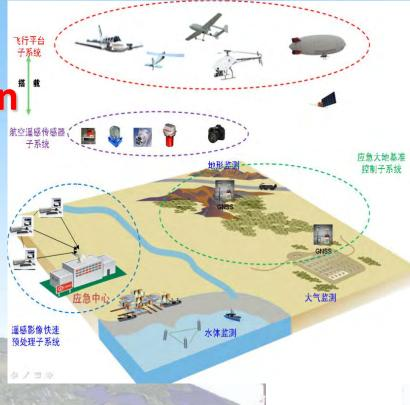


### **Emergency Mapping Capability**



## **National Emergency Mapping Forces**

- Nation wide
- Space-Air-Ground integration
- High suitability
- High flexibility
- High reliability
  - **Quick service**



# Thank you!

IN IS STREET IN

PLEA CH