Strengthening National Geospatial Information Management positioning geospatial information to effectively address global challenges







UN-GGIM EXPANDED BUREAU MEETING

23 November 2018 Deqing, Zhejiang Province, China



United Nations Secretariat

Positioning geospatial information to effectively address global challenge ggim.un.org

Provisional Agenda

- 1. Welcome and introductions
- 2. United Nations World Geospatial Information Congress Reflections
- 3. Committee of Experts Programme of work
- 4. Provisional Agenda for the 9th Session of the United Nations Committee of Experts on Global Geospatial Information Management
- 5. Date and time of next Expanded Bureau Meeting
- 6. Any other matters
- 7. Wrap up and close



19 – 21 November 2018 Deging, Zhejiang Province

China



19 – 21 November 2018 Deqing, Zhejiang Province China

http://ggim.un.org/unwgic/

Promoting comprehensive dialogue with all relevant actors (ECOSOC 2011/24)



19 – 21 November 2018 Deqing, Zhejiang Province China

Provisional Agenda;

- 1. Welcome and introductions
- 2. United Nations World Geospatial Information Congress Reflections
- 3. Committee of Experts Programme of work
- 4. Provisional Agenda for the 9th Session of the United Nations Committee of Experts on Global Geospatial Information Management
- 5. Date and time of next Expanded Bureau Meeting
- 6. Any other matters
- 7. Wrap up and close



Positioning geospatial information to effectively address global challenges ggim.un.org



UN-GGIM Bureau:

Co-Chairs: Cameroon, China, Netherlands

Rapporteur: Chile

UN-GGIM Regional Committees & Chairs:

Africa: SenegalAmericas: Mexico

• Arab States: Saudi Arabia

• Asia-Pacific: Australia

• Europe: Slovenia

The Committee of Experts is the peak intergovernmental body to liaise and coordinate among Member States, and between Member States, international organizations and stakeholders, to foster better coordination and coherence in geospatial information management





UN-GGIM International Networks:

Academic Network
Private Sector Network

Geospatial Societies
United Nations System Network







Positioning geospatial information to effectively address global challenges

Agenda item #3: Committee of Experts Programme of work

Geospatial information for sustainable development – Working Group on Geospatial Information of the IAEG-SDGs

Global Geodetic Reference Frame for Sustainable Development – Subcommittee on Geodesy

Integration of Statistical and Geospatial Information – Expert Group on the Integration of Statistical and Geospatial Information (Global Statistical Geospatial Framework)

Land Administration and Management – Expert Group on Land Administration and Management (proposing a Framework on Effective Land Administration)

Legal and policy Frameworks in Geospatial Information Management - Working Group on legal and Policy Frameworks for Geospatial Information Management (engages the International Bar Association)

WORLD GEOSPATIAL INFORMATION CONGRESS

19 – 21 November 2018 Deqing, Zhejiang Province

China

Agenda item #3: Committee of Experts Programme of work

Marine Geospatial Information including inland waters and waterways - Working Group on Marine Geospatial Information (engages the International Hydrographic Organization)

Geospatial Information and Services for Disasters - Working Group on Geospatial Information and Services for Disasters

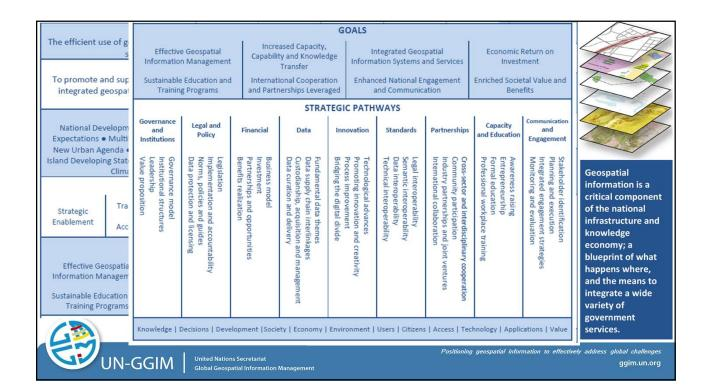
Operationalizing the Integrated Geospatial Information Framework including the development of overarching implementation guidance for Member States

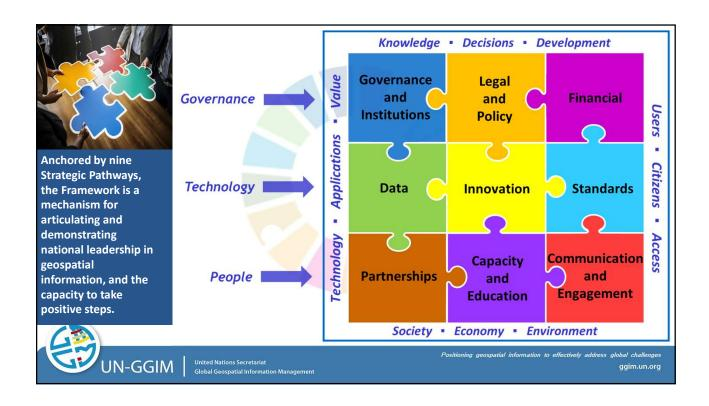
Building upon the work of –

- a) Shared principles for the management of geospatial information
- b) Trends on national institutional arrangements in the geospatial information management
- c) Global fundamental geospatial data themes



19 - 21 November 2018 Deging, Zhejiang Province






Provisional Agenda;

- 1. Welcome and introductions
- 2. United Nations World Geospatial Information Congress Reflections
- 3. Committee of Experts Programme of work
- 4. <u>Provisional Agenda for the 9th Session</u> of the United Nations Committee of Experts on Global Geospatial Information Management
- 5. Date and time of next Expanded Bureau Meeting
- 6. Any other matters
- 7. Wrap up and close



Positioning geospatial information to effectively address global challenges ggim.un.org





Dates to note:

2 – 4 April 2019, Geospatial World Forum, Amsterdam

29 Apr – 3 May 2019, First session of UNGEGN, UN Headquarters, New York

7 – 9 August 2019, ninth session of UN-GGIM, UN Headquarters, New York



Strengthening National Geospatial Information Management



The 9th session of the United Nations Committee of Experts on Global Geospatial Information Management, is scheduled to be held from 7 – 9 August 2019 at UNHQ New York

Strengthening national geospatial information management to support Member States implementing national strategic priorities for the wellbeing people, planet and prosperity, and to keep the promise to leave no one behind



THANK YOU



United Nations Secretariat Global Geospatial Information Management Positioning geospatial information to effectively address global challenges ggim.un.org