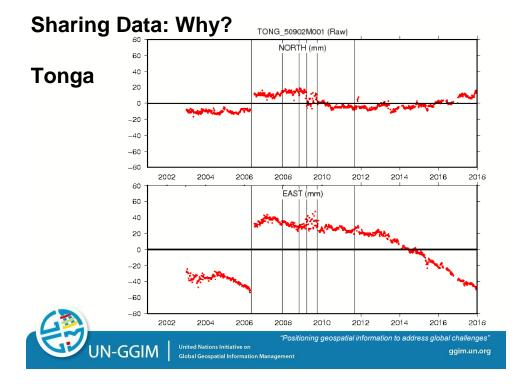


### **Sharing Data: Why?**

- · Sharing brings benefits
  - Helps to ensure to you access to data from others
    - · Link your datum to the rest of the world
  - Your data can be incorporated in to useful products and services
  - Examples include
    - AUSPOS
    - Sea level change mapping
    - Regional tectonic mapping
  - Future examples may include:
    - GNSS Tsunami warnings
    - GNSS weather forecasting





## **Sharing Data: Global + Regional Initiatives**

- International GNSS Service (IGS)
  - · GNSS data
  - · Built for scientific applications
  - Societal applications increasing
- UN-GGIM-AP APREF
  - GNSS data
  - · Linking and defining national datums
  - · Societal applications increasing



# Regional and Global Initiatives: IGS



# Regional and Global Initiatives: APREF





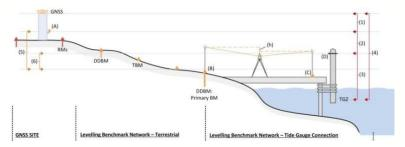
### Australia's Approach to GNSS Data



To the extent possible under law, the material on this website is supplied as-is and as-available, and Geoscience Australia makes no representations or warranties of any kind whether express, implied, statutory, or otherwise. This includes, without limitation, warranties of title, merchantability, fitness for a particular purpose, non-infringement, absence of latent or other defects, accuracy, or the presence or absence of errors, whether or not known or discoverable. Where disclaimers of warranties are not allowed in full or in part, this disclaimer may not apply.



#### **Sea Level Data**



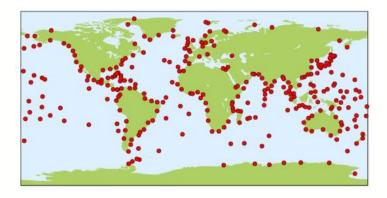
 The Global Sea Level Observing System (GLOSS) is an international programme conducted under the auspices of the Joint Technical Commission for Oceanography and Marine Meteorology (JCOMM) of the World Meteorological Organisation (WMO) and the Intergovernmental Oceanographic Commission (IOC)

See <a href="http://www.gloss-sealevel.org/">http://www.gloss-sealevel.org/</a>

"Positioning geospatial information to address global challenges"

—GGIM United Nations Initiative on ggim.un.org

#### **Sea Level Data**




- Global Sea Level Observing System (GLOSS) stations
- · Data available for download
- · Data licensing unclear

"Positioning geospatial information to address global challenges"

JN-GGIM United Nations Initiative on Global Geospatial Information Management ggim.un.org

## **Gravity Data**



- Relative gravity data (airborne, ship-borne, ground-based)
- · Absolute gravity data
- International Gravity Field Service (IGFS)
  - See http://igfs.topo.auth.gr/
- · International Gravimetric Bureau
  - See <a href="http://bgi.omp.obs-mip.fr">http://bgi.omp.obs-mip.fr</a>
- Data licensing unclear

"Positioning geospatial information to address global challenges" ggim.un.org

#### **Issues**

- Who's using our data?
- · Is it appropriate? Are we comfortable with it?







"Positioning geospatial information to address global challenges"

United Nations Initiative on Global Geospatial Information Management

## Next steps?

- Ask UN-GGIM to assist with the development of template licensing agreement for use in the Asia-Pacific
- UN-GGIM to work with GEO and other scientific organisations to clarify data licensing
- UN-GGIM-AP WG1 and PGSC development a letter of understanding around the issues associated with sharing geospatial data
- · Workshop outcomes to reported back into UN-GGIM



"Positioning geospatial information to address global challenges"
ggim.un.org

