)IIC TECHNOLOGIES



Geospatial Research & Innovations

3D Model created by IIC

Rajesh Alla, Chairman & MD IIC Technologies Limited, India 29 Nov 2017 Mexico City /

Session 3

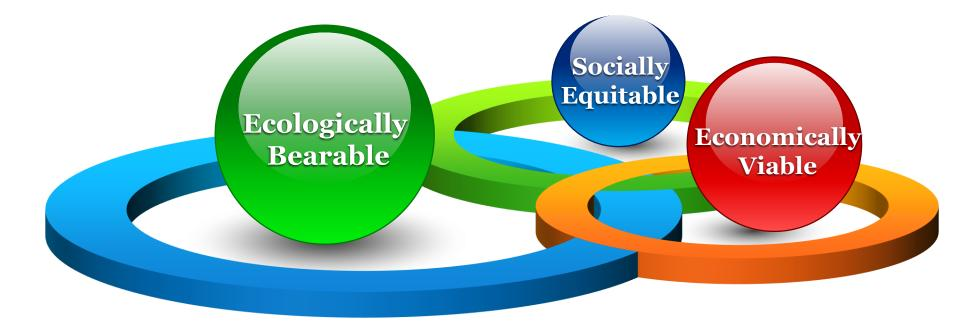


Scaling up geospatial research and innovation to meet the needs of the SDGs



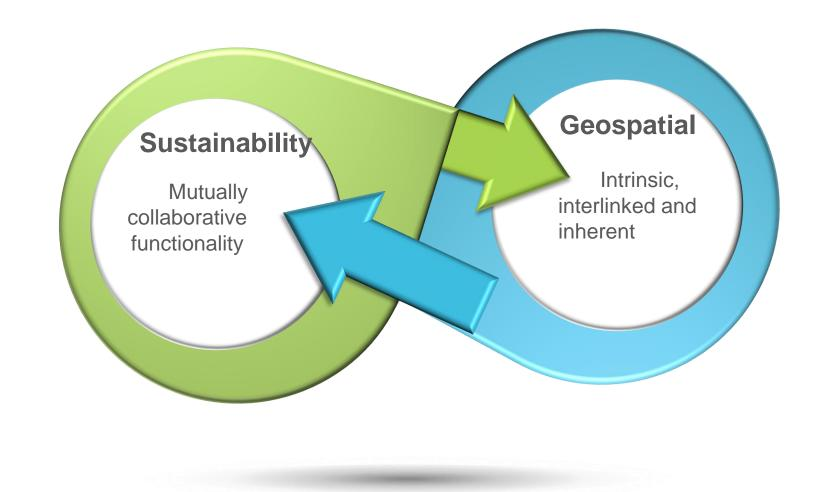


Sustainable Development in its current definition revolves around "Humans"



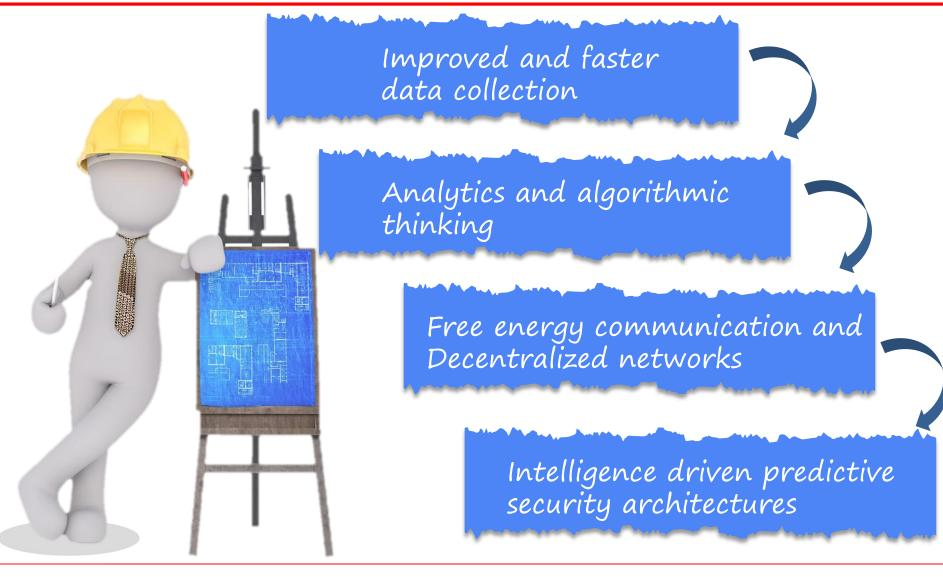
Sustainability and Geospatial





Drivers for Maximum Impact






NEW PATHS, NEW APPROACHES

differences in population health across the globe. Deployment of GIS to significantly enhance our capability to identify diseases, their movement pattern,

enhance our capability to identify diseases, their movement pattern, and trends across geographies, proactively addressing remedial measures to ensure good health and well-being for all.



Research in Medical GIS


Identifying similarities and



Planning Sustainable Cities



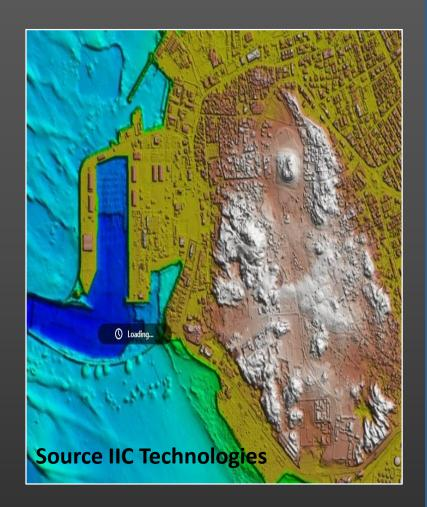
- acquisition of spatio-temporal data in real time;
- deploying mobile geospatial sensor platforms;
- managing dynamic big-datasets;
- interpretation of big-data analytics;
- privacy and data security;
- ethical challenges in dealing with geospatial data.



Ocean & Climate Change Studies



- diverse data sources;
- spatial and temporal components and their correlations over time;
- multiple dimensions of data collected from physical, chemical, and biological oceanography; marine environment and economy;
- specific attributes such as, water temperature, salinity, pH, density, and velocity
- data validity;
- privacy and confidentiality.



Clean Energy




- choice of optimal location for producing energy using multi-factor analysis;
- terrain analysis;
- population-density analysis;
- analytics to identify vulnerabilities before failure, monitor with realtime data weather conditions, power demand, and outages;
- improve efficiencies with predictive analysis of risks, equipment and system conditions and possible outages



Clean Water

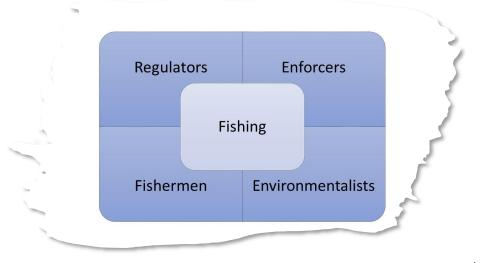


- identify location-based details of water contamination;
- prepare water-quality maps with overlay of sanitation data to identify areas for water treatment and monitor drinking water quality;
- Research remote sensing technologies to identify potential sources of clean water (both above ground and under ground; aquifer mapping)




Fusion of thematic datasets in Fishing – NaAvic an IIC initiative





- NaAvic app will provide rich data sets for safe navigation and 3D view of seabed suitable for identifying optimal fishing areas
- App will allow easy sharing of info through crowdsourcing on-the-go
- Improved and safe navigation guidance

- Fuse hydrographic chart data with enhanced seabed depiction in known fishing areas
- Increase efficiency and revenue from fishing efforts
- Addresses the needs of stakeholders of the fishing industry



Technology Integration Imperatives for Urban / Smart City Planning



- Apply big data analytics to derive information to aid improved safety, efficient use of natural resources, protection of environment, and facilitate smart and responsible citizenry;
- Dynamic resource modeling;
- Improved decision making at people level

 Digitize city objects into spatial, thematic, and physical property layers;

C TECHNOLOGIES

- Extensive and efficient deployment of survey and imaging devices;
- Use of open-source standards to assure spatial interoperability.





Facilitate seamless sharing 01	Security and authorization 02
Miniaturization of technologies 03	Portability and ease of using data collecting devices 04
Interoperability of systems, devices, and data 05	Capacity building with multidisciplinary orientation 06
IPR issues 07	An open-mindset 08



Algorithmic thinking and deep machine learning 01	Managing heterogeneous Big Datasets 02
Cloud computing and holographic memories 03	Open-air free-energy communications 04
Decentralized and loosely coupled networks 05	Multi-factor and dynamic 06
Big-data and smart-data analytics 07	Visualization and data modeling 08

Thank you





Rajesh Alla

IIC Technologies Limited

91 40 6791 4456

raj.alla@iictechnologies.com

www.iictechnologies.com